

ISSN 0386 - 5878 Technical Note of PWRI No. 4340

ICHARM Publication No.32

Report on 2014-2015 M.Sc. Program, "Water-related Disaster Management Course of Disaster Management Policy Program"

September 2016









International Centre for Water Hazard and Risk Management Under the auspices of UNESCO(ICHARM) Public Works Research Institute (PWRI)

Copyright © (2016) by P.W.R.I.

All rights reserved. No part of this book may be reproduced by any means, nor transmitted, nor translated into a machine language without the written permission of the President of P.W.R.I.

この報告書は、国立研究開発法人土木研究所理事長の承認を得て刊行したも のである。したがって、本報告書の全部又は一部の転載、複製は、国立研究開 発法人土木研究所理事長の文書による承認を得ずしてこれを行ってはならない。

ISSN 0386-5878 Technical Note of PWRI No. 4340 September 2016

Technical Note of PWRI

Report on 2014-2015 M.Sc. Program, "Water-related Disaster Management Course of Disaster Management Policy Program"

September 2016

International Centre for Water Hazard and Risk Management under the auspices of UNESCO (ICHARM) Public Works Research Institute (PWRI)

Report on 2014-2015 M.Sc. Program,

"Water-related Disaster Management Course of Disaster Management Policy Program"

By

International Centre for Water Hazard and Risk Management under the auspices of UNESCO (ICHARM)

> Shinji Egashira, Training and Research Advisor Katsuhito Miyake, Chief Researcher Katsuichi Tadokoro, Administrative head Takashi Shirai, Chief staff

Masahiko Ohkubo (Proofreading)

ICHARM conducted a one-year Master's program entitled the "Water-related Disaster Management Course of Disaster Management Policy Program" from 3rd October 2014 to 17 September 2015 in collaboration with JICA and GRIPS. The thirteen students were mainly technical officials, engineers or researchers in the field of river management or water-related disasters in developing countries.

This course aims to foster solution-oriented practitioners with solid theoretical and engineering bases who can serve for planning and practices of flood management within the framework of integrated river basin management at all levels from nations to localities.

In the first half of the course, the students mainly attended lectures and exercises; in the second half, they worked on their individual studies, this enabling them to prepare and complete their master's theses and to visit numerous locations across Japan over the course of several field trips in order to learn about up-to-date flood control countermeasures in action.

This report details the course activities and the achievements thereof and aims to contribute improvements in the next year.

Contents of Report on 2014-2015 M.Sc. program, "Water-related Disaster Management Course of Disaster Management Policy Program"

- Table of Contents -

Photo Collection

| Bac | kground and Objectives of this Course | 1 |
|---|--|---|
| 1.1 1.2 1.3 1.4 1.5 | Objectives of this CourseOutputs of this CourseFeatures of this CourseQualification for this Course1.5.1Application as JICA Trainee1.5.2Direct Application to GRIPS1.5.3Final Decision on Acceptance of Students | 3 3 4 4 |
| Course Content | | |
| 2.12.22.3 | Course Curriculum | 9 |
| 2014 | I-2015 Activity Report | |
| Mas | ter's Thesis | 25 |
| Course Evaluation and Issues for Future Improvement | | |
| 5.1 5.2 | 5.1.1 Course in General5.1.2 Course Specifics5.1.3 This year's point for improvement and the outcome | |
| Con | clusion | 41 |
| | 1.1 1.2 1.3 1.4 1.5 1.6 Cou 2.1 2.2 2.3 2014 Mass Cou 5.1 5.2 | 1.1 Background of this Course 1.2 Objectives of this Course 1.3 Outputs of this Course 1.4 Features of this Course 1.5 Qualification for this Course 1.5.1 Application as JICA Trainee 1.5.2 Direct Application to GRIPS 1.5.3 Final Decision on Acceptance of Students 1.6 Organization of Course Teaching Personnel. Course Content |

- Annexes -

| Annex I | List of Students | Annex 1 |
|-----------|---------------------------------|----------|
| Annex II | Detailed Schedule of the Course | Annex 3 |
| Annex III | Curriculum List | Annex 11 |
| Annex IV | Course Syllabuses | Annex 17 |
| Annex V | Itineraries of Field Trips | Annex 33 |

JICA Opening Ceremony (October 4)



Cngratulatory address By Mr. Kimura, Director, JICA Tsukuba

Congratulatory address By Prof. Takeuchi, ICHARM Advisor



Congratulatory address By Prof. Ando, GRIPS

Address by participant representative Mr. Kirushnarupan



Welcome Meetinig (October 4)







Lectures (1)



Prof. Koike, ICHARM

Prof. Takeuchi, ICHARM



Prof. Fukuoka, Chuo University


Prof. Egashira, ICHARM



Prof. Huang, Sophia University

Prof. Kondo, Sabo and Landslide Technical Center

Lectures (2)



Asso. Prof. Sayama, ICHARM

Asso. Prof. Yorozuya, ICHARM



Asso. Prof. Kibler, ICHARM


Prof. Oki, The University of Tokyo



Mr. Watanabe, International Institute for Social Development and Cooperation


Prof. Hayashi, Kyoto university

Lectures (3)




Prof. Sasahara, Kouchi university

Prof. Sugai, The University of Tokyo



Dr. Tsunaki, Sabo and landslide Technical Center


Dr. Takanashi, Asia Air Survey Co., Ltd.



Prof. Uomoto, PWRI


Dr. Osanai, PWRI

Lectures (4)



Dr. Ushiyama, ICHARM

Dr. Kwak, ICHARM




Dr. GUSYEV, ICHARM

Dr. Hasegawa, ICHARM



Dr. Shrestha, ICHARM

Hydraulics exercise held at an experiment station in Tsukuba city (Dec. 9)



Exercise on Project Cycle Management (Jan. 6, 7 and 8)



Discharge observation exercise at Asahi bridge over Shinano river (April 24)




Photo 9

Site Visit Geospatial Information Authority of Japan (Nov. 27) National Research Institute for Earth Science and Disaster Prevention (Jan. 23)



Site Visit to Tone River Basin (Oct. 29, 30 and 31)



Oct. 29 Tone Canal Tone Canal Management and Construction Office of Japan Water Agency





Site Visit to Tone River Basin (Oct. 29, 30 and 31)



Site Visit to Tone River Basin (Oct. 29, 30 and 31)





Site Visit Urban River in Japan (Dec. 17, 18 and 19)





Site Visit Urban River in Japan (Dec. 17, 18 and 19)



Kawawa Retarding Basin (Dec. 18)

Onmawashi Park Underground Reservoir (Dec. 18)




Site Visit to Urban River in Japan (Dec. 17, 18 and 19)



Japan Meteorological Agency (Dec. 19)







UN World Conference on Disaster Risk Reduction in Sendai on March 14



Site Visit The Restoration of the Tohoku Region (Ishinomaki city) (Mar. 14)





Site Visit Fukuoka Weir (April 3)



Site Visit Shinano River Basin (April 23, 24 and 25)



Museum of Ohkouzu Diversion Channel (April 23) GRIP FRANK ELL

Site Visit Shinano River Basin (April 23, 24 and 25)

Sagurigawa Dam, MLIT (April 24)








Yodo River Museum (May 28)







Amagase Dam, MLIT (May 29)



The Lake Biwa Canal (May 30)



Site Visit Hakojima Anti-Flood Pond (Jun 12)



Final Presentation (1)

(August 12)



Mr. BHUAYAN Md Abu Baker Siddique

Mr. GONZALEZ ROJAS Jorge Andres



Mr. NAWAI Josefa


Mr. SHARMA Sanjay Kumar



Mr. SYED Mohd Faiz (Best Research Award) Mr. VIRK Muhammad Irfan

Final Presentation (2)

(August 12)



Mr. CHEEMA Sohail Babar

Ms. Aye Aye Naing



Mr. OTIENO George Chilli (Best Research Award)

Ms. BARASA Betty Namulunda



Mr. COLLINS Otieno Odhiambo

Final Presentation (3)

(August 12)



Mr. NAVARATHINAM Kirushnarupan

Mr. VALLIPURAM Thavakkumar



Closing Ceremony (Sept. 16)



Closing Ceremony (Sept. 16)



Graduation Ceremony at GRIPS (Sept. 17)



Graduation Ceremony at GRIPS (Sept. 17)





Chapter 1: Background and Objectives of this Course

1.1 Background of this Course

Natural disasters cause human tragedy and economic loss, and hamper the development of the countries where they occur. In particular, due to recent urbanization in developing countries, there is a tendency for the poor to be forced to settle in buildings and areas that are vulnerable to natural disasters. This significantly increases vulnerability to natural disasters in developing countries.

During natural disasters, particularly the mitigation of water-related damage from floods and droughts is a major challenge that needs to be overcome through the cooperation of the international community in order to ensure development of sustainable human societies and alleviation of poverty. Such devastating disasters have not only been statistically increasing, but also expanding especially in Asia and Africa (Figure 1-1). According to a UN population projection (UN World Urbanization Prospects 2005), urban population will continue growing in size and proportion across the world, and most of the growth will be seen in developing countries. For example, between 2000 and 2030, the urban population in Asia and Africa is projected to increase rapidly, growing from 1.36 to 2.64 billion and 294 to 742 million, respectively (Figure 1-2). Projections show that, even in the next 10 years, rapid population growth will occur in major waterfront cities in Asia, e.g. Dhaka (Bangladesh), Mumbai (India) and Jakarta (Indonesia). If appropriate measures are not taken to protect these cities, their vulnerability to major water-related disasters, such as floods, storms and tsunamis, is likely to become increasingly high (Figure 1-3).

Asia alone accounts for over 80% of worldwide fatalities due to water-related disasters (Figure 1-4). Looking ahead, it is predicted that precipitation and its patterns of distribution will change due to climate change, and this may exacerbate the intensity and frequency of water-related disasters. Sea level is expected to rise worldwide due to global warming, which in turn will worsen exposure of coastal areas, delta areas in the lower reaches of rivers, and small islands.

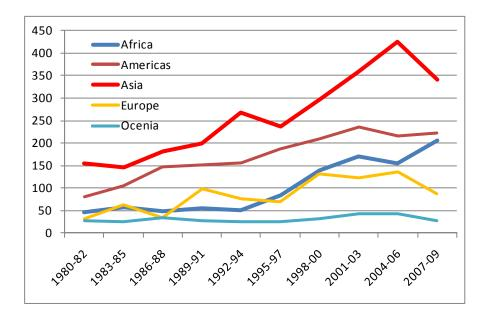
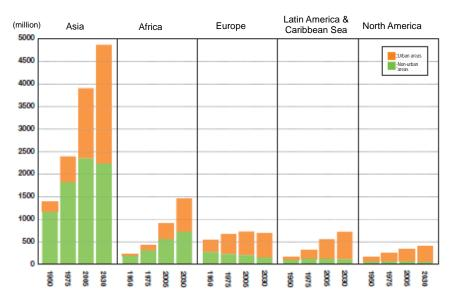
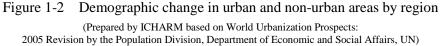
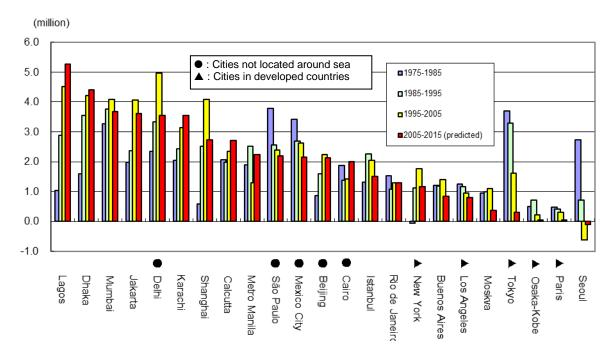
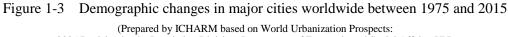


Figure 1-1 Annual variation in the number of water-related disasters by region (Prepared by ICHARM based on CRED EM-DAT)









2005 Revision by the Population Division, Department of Economic and Social Affairs, UN)

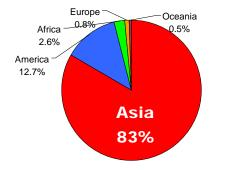


Figure 1-4 Distribution of fatalities due to water-related disasters (1980–2006)

(Prepared by ICHARM based on CRED EM-DAT)

In order to reduce the impact of natural disasters, well-balanced risk management before, during, and after disasters must be established in a multi-disciplinary manner, covering measures that involve infrastructure such as dams and levees, measures that involve non-infrastructure such as flood warning systems, risk-map/hazard-map and social psychology. To meet this need, disaster management experts must be created through professional education and training so that they can develop appropriate disaster management policies and techniques based on local conditions and needs, and exchange various information with local residents in order to raise awareness of disaster prevention in local communities.

Given these circumstances, in order to enhance the capabilities of experts in developing countries to cope with water-related disasters, ICHARM, the National Graduate Institute for Policy Studies (GRIPS), and the Japan International Cooperation Agency (JICA) jointly launched a master's degree program called the "Water-related Disaster Management Course of Disaster Management Policy Program" (afterwards referred to as "the course") in 2007. JICA also internally calls it "Group and Region-Focused Training: FLOOD DISASTER MITIGATION." The course marked its eighth year.

In March 2015, Japan hosted the third United Nations World Conference on Disaster Reduction in Sendai, Japan, and the government of Japan announced the Sendai Cooperation Initiative for Disaster Risk Reduction. In this initiative, as a country advanced in disaster risk reduction, Japan declares to provide non-structural assistance such as assistance for establishing legislation, institutions and systems, as well as human resource development, and lists concrete measures including human resource development, training, exercise and technology transfer for disaster risk reduction policy planning and emergency disaster relief (both domestic and international).

The intent of this part of the initiative precisely matches the goal of the course, which is capacity development for disaster management policy planning. In step with the spirit of the Sendai Cooperation Initiative, the significance of the course is higher than ever before.

1.2 Objectives of this Course

Against this background, we have set the final goals and objectives of the course to be as follows.

<Overall Goal>

The damage of water-related disasters is reduced by planning and implementing the countermeasures of water-related disasters in their countries.

<Program Objective>

The participant's capacity to practically manage the problems and issues concerning water-related disasters is developed for contributing to mitigation of water-related disasters in their countries.

1.3 Outputs of this Course

Participants are expected to achieve the following outputs;

- (1) To be able to explain basic concept and theory on generation process of water-related disasters, water-related hazard risk evaluation, disaster risk management policy and technologies.
- (2) To be able to explain basic concept and theory on flood countermeasures including landslide and debris flow.

- (3) To formulate the countermeasures to solve the problems and issues concerning water-related disasters in their countries by applying techniques and knowledge acquired through the program.
- 1.4 Features of this Course

The course is characterized by the three following points:

I. "Problem Solving-Oriented" course

In order to manage major disasters, it is essential to develop disaster management capabilities at the level of the organization as well as the abilities of the individuals within that organization, since there is always a limit on what each individual can achieve.

JICA training programs in recent years have shifted their focus to "problem solving-oriented training" which aims to improve the ability of organizations to deal with relevant problems and situations. This shift of course emphasis is based on the idea that such training delivers a dual benefit. First, the training will be more effective and efficient for each student if they first identify water issues specific to their countries and then proactively study in order to solve them. Moreover, it will produce results which are effective for solving the issues faced by the respective students' organizations.

Based on this course philosophy, this course is designed not to be one in which students are, in some way, forced to study but one in which they think independently and find solutions to issues that are of interest to them. One of the requirements for graduation from this course is to write a master's thesis on an issue which each student identifies and to which they find their own solution. Such assignments help students develop the ability to formulate integrated flood mitigation plans, and help them address other issues at home.

II. "Practical" rather than "Theoretical"

To make the course solution-oriented, lectures and exercises which are practical rather than theoretical are provided on the course in order to enable students to work effectively in actual situations. For this reason, field trips are an essential part of the course.

III. 1 year master's course

This master's course is intended for personnel working in administrative organizations. For this reason, it is designed to let them earn a master's degree within a single year rather than the usual two years so that they do not have to be absent from work for an excessively long period.

1.5 Qualification for this Course

There are two methods for attendance of this course. In the first, trainees of the JICA training program "TRAINING FOR EXPERT ON FLOOD-RELATED DISASTER MITIGATION," who were recruited and selected by overseas JICA offices, participate as GRIPS students. In the second, students apply directly and are accepted for GRIPS. For the former, the overseas JICA offices in each country determine course participation once they have checked and understood the needs of participation with the relevant organizations in that country in advance, which means that students from countries for which participation has not been determined are unable to participate.

1.5.1 Application as JICA Trainee

According to the preliminary participation needs survey, the candidate countries, eligible organizations, and requirements for applicants were as follows.

Target Regions or Countries: 24 countries

Republic of Albania, People's Republic of Bangladesh, Republic of Colombia, Federal Democratic Republic of Ethiopia, Grenada, Republic of Haiti, Malaysia, Republic of Moldova, Mongolia, Republic of Mozambique, Republic of the Union of Myanmar, Lao People's Democratic Republic, Federal Democratic Republic of Nepal, Federal Republic of Nigeria, Republic of the Philippines, Saint Vincent and the Grenadines, Kingdom of Saudi Arabia, Republic of Serbia, Solomon Islands, Republic of South Africa, Kingdom of Thailand, The Democratic Republic of Timor-Leste, Bolivarian Republic of Venezuela, Socialist Republic of Viet Nam

Eligible/Target Organization:

Governmental organizations concerning river management or water-related disasters

Nominee Qualifications:

Applicants should;

- (1) be nominated by their governments.
- (2) be technical officials, engineers or researchers who have three (3) or more year of experience in the field of flood management in governmental organizations.
 (* Basically, researcher in the University (ex: professor, etc.) are excluded.)
- (3) be university graduates, preferably in civil engineering, water resource management, disaster mitigation, or related department.
- (4) be proficient in basic computer skills.
- (5) be proficient in English ---with a minimum TOEFL score of Internet-Based Test (iBT) 79 (Paper-Based Test 550), IELTS 6.0 or its equivalent.
- (6) be in good health, both physically and mentally, to participate in the program in Japan.
- (7) be over twenty-five (25) and under forty (40) years of age.
- (8) not be serving any form of military service.

1.5.2 Direct Application to GRIPS

Requirements for direct application to GRIPS were as follows.

To be eligible for admission to this master's program, an applicant

- 1) must hold a bachelor's degree or its equivalent from a recognized/accredited university of the highest standard in the field of civil engineering, water resource management, or disaster mitigation.
- 2) must have working knowledge of civil engineering, especially of hydraulics and hydrology.
- 3) must be familiar with mathematics such as differentiation and integration techniques.
- 4) must satisfy the English language requirements with a minimum TOEFL score of Internet-Based Test (iBT) 79 (Paper-Based Test 550), IELTS 6.0 or its equivalent.
- 5) must be in good health.

1.5.3 Final Decision on Acceptance of Students

After recruiting students through 1.5.1 and 1.5.2, the committee of the Disaster Management Policy Program, directed by Professor Shoichi Ando of the National Graduate Institute for Policy Studies, made the final decision on the enrollees to the program. The committee consisted of the following members:

- Prof. Shoichi Ando, Director of Disaster Management Policy Program, GRIPS
- Prof. Hitoshi Ieda, Tokyo University; also Deputy Director of Disaster Management Policy Program, GRIPS
- Senior Prof. Shigeru Morichi, GRIPS
- Prof. Ikuo Shimomura, GRIPS
- Prof. Hideo Fukui, GRIPS
- Dr. Toshiaki Yokoi, director, IISEE, BRI
- Dr. Tatsuya Azuhata, Chief Research Scientist, IISEE, BRI
- Dr. Kuniyoshi Takeuchi, Director, ICHARM
- Special Prof. Hiroshi Ikeya, GRIPS
- Prof. Fumio Takeda, GRIPS

As a result of deliberations among program committee members, a total of 13 students were selected. Annex 1-1 shows the list of students. Please note that for this academic year, the 13 students will be participating as JICA trainees.

1.6 Organization of Course Teaching Personnel

The course uses the following organizational structure for teaching personnel. Please note that all instructors were appointed as collaborative faculty by GRIPS.

International Centre for Water Hazard and Risk Management (ICHARM), PWRI

| Toshio Koike |
|--------------------|
| Kuniyoshi Takeuchi |
| Shinji Egashira |
| Takahiro Sayama |
| Miho Ohara |
| Atsuhiro Yorozuya |
| Kelly Kibler |
| |

In accordance with the research themes of the students, ICHARM researchers in the relevant fields provided instructions whenever necessary.

Chapter 2: Course Content

2.1 Course Schedule

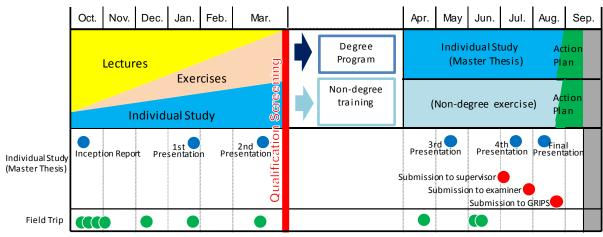


Figure 2-1 Conceptual figure of course schedule

The course was conducted over a period of around one year, from October 1, 2014 (date of arrival in Japan) to September 18, 2015 (departure date). The opening ceremony at GRIPS was held on October 2, 2014, and the graduation ceremony on September 17, 2015.

Figure 2-1 shows a course schedule.

The first half of the course (October to March) consists mainly of "Lectures" (10 subjects) and "Exercises" (3 subjects). Several "Site Visit (1 subject)" are also conducted throughout the year to enhance the students' understanding of the content of the lectures. In addition, in order to provide opportunities for students to learn about the latest knowledge and trends regarding water-related disasters, students are required to attend some ICHARM R&D Seminars held with invited experts.

In late March the Qualification Screening was held, in which ICHARM faculty determined whether students had the levels of knowledge required to write a master's thesis.

In the second half of the course (April to September), students conducted Individual Study (1 subject), consulting with their supervisors (ICHARM researchers, etc.) as they proceeded to complete their master's theses. To check progress on master's theses, individual students are given opportunities of Interim Presentations of around ten minutes about once every one to two months. In these presentations, students receive advice from other students and supervisors as necessary. After submitting their master's theses, students, who are accepted through the JICA recruitment procedure, start creating Action Plans for activities that they will perform after they return to their home countries.

Table 2-1 shows a summary of the year's course schedule. In addition, the overall course timetable is described in detail in Annex 2-1.

Table 2-1Main schedule for year

Red: Thesis related, Blue: Site visit

| I | Date Event | |
|----------|--|---|
| 2014 | | |
| October | 2 nd (Thu) | Entrance Guidance & Orientation at GRIPS |
| | 3 rd (Fri) | Ph.D. & M.Sc. Joint Opening Ceremony at ICHARM |
| | 10 th (Fri) | Visit to Urban Renaissance Agency |
| | 17 th (Fri) | Presentation on Inception Report |
| | 29 th (Wed) 31 st (Fri) | Site Visit to Nikko (Watarase Retarding basin, Kinu River and Kawaji Dam) |
| November | | |
| | 10 th (Mon) | Joint Class (Public Works Research Institute and Building Research Institute) |
| | 19 th (Wed) | Introduction of ICHARM research activities |
| December | | |
| | 17 th (Wed) | Site Visit to Urban River (Kanto Regional Bureau of MLIT, Tsurumi River Basin |
| | -19 th (Fri) | Information Center and JMA) |
| 2015 | | |
| January | 6 th (Tue) | Exercise on Project Cycle Management (PCM) |
| | -8 th (Thu) | |
| | 23 th (Fri) | 1 st Interim Presentation |
| | 26 th (Mon)- | Lectures at GRIPS |
| February | | |
| | -6 th (Fri) | Lectures at GRIPS |
| March | | |
| | 14 th (Sat) | The 3 rd World Conference on Disaster Risk Reduction in Sendai |
| | -15 th (Sun) | 2 nd Interim Presentation |
| | 27th (Fri) | |

| | Date | Event |
|-----------|---|--|
| April | 17 th (Fri) 23 rd (Thu)-25 th (Sat) | ICHARM Open Day Site Visit to Shinano River, (Exercise on river discharge measurement in Uono River) |
| May | 13 th (Wed) 27 th (Wed)-30 th (Sat) | 3 rd Interim Presentation in ICHARM Auditorium Site Visit to Yodo River Basin |
| June | 12 th (Fri) | Site Visit to Hakojima Retarding Basin |
| July | 3 rd (Fri) 5 th (Sun) 8 th (Wed) 24 th (Fri) | Deadline of the 1 st draft thesis to ICHARM Supervisor Flood Fighting Drill in Joso City 4 th Interim Presentation in ICHARM Auditorium Deadline of the 2 nd draft thesis to ICHARM Supervisor |
| August | 12 th (Wed) 31 st (Mon) | Final Presentation in ICHARM Auditorium Deadline of final thesis |
| September | 9 th (Wed) 16 th (Wed) 17 th (Thu) | Presentation on Action Plan at ICHARM Closing Ceremony at JICA Graduation Ceremony at GRIPS |

2.2 Course Curriculum

2.2.1 Lectures and Exercises

The course is oriented towards problem solving and focuses on application to actual tasks. Therefore, in addition to basic studies on water hazard risk management, it is characterized by heavy emphasis on studies and exercises involving actual applications.

Table 2-2 shows the list of course classes. Overall, the course consists of 15 subjects in three categories: I. Required Course, II. Recommended Course and III. Elective Course. In the main, lecture-oriented courses are Recommended Course, and exercise-oriented courses are Elective Course.

Each subject consists of 15 periods. All the Recommended Courses are compulsory (lectures: two credits), all the Elective Courses are optional (exercises: one credit), and the Individual Study counts as ten credits. To be awarded a master's degree, students must earn at least 30 credits, 16 credits of which must be from the Recommended Courses. Students are awarded a master's degree on "Disaster Management" after having earned the necessary credits and passing the thesis review. Students on this master's course do not have to take all subjects to earn the necessary credits, but they usually do.

Annex 2-2 lists the curriculum for each course, and Annex 2-3 gives the syllabus for each subject.

2.2.2 Lecturers

Lecturers for this course include not only ICHARM researchers but also many professionals invited from PWRI, National Institute for Land and Infrastructure Management (NILIM) and universities, etc., so that students can learn the latest knowledge and technologies. As shown in Table 2-3, a total of 39 lecturers were involved in this course from outside and inside ICHARM: 10 from universities, 8 from incorporated government agencies, foundations, research institutes of private corporations, 2 from PWRI, and 19 from ICHARM.

With respect to the implementation of lectures, exercises, and individual studies on this course, the ICHARM staff and responsible lecturers are also contracted to provide supervision as GRIPS coordinating instructors.

2.2.3 Field Trips and Lectures conducted by officials related to Disaster Prevention Administration This course includes field trips to retarding basins, diversion channels, dams, and sediment control and landslide prevention works in addition to lectures and exercises at ICHARM so students can learn by experiencing the actual local conditions related to Japan's flood control measures for themselves. Students also visit Regional Bureaus of the Ministry of Land, Infrastructure, Transport and Tourism and local government offices to listen to lectures given by disaster prevention officials whose work involves direct interaction with local residents. These officials give explanations of the flood information transmission systems and flood hazard maps used in Japan so that students can enhance their understanding of the problems actually encountered by Japanese disaster prevention authorities. Table 2-4 shows the list of field trip sites. The field trip sites were carefully selected so that students can actually observe the flood prevention facilities described in lectures and see representative flood prevention facilities in Japan. To ensure that they are not simply enjoyed in the manner of leisure excursions, students are required to submit reports after field trips so as to enhance their understanding of the relevant issues. Annex 2-4 shows the itineraries of the field trips.

| Category | Course No. | Course Title | Instructor | Term | Credit | Required/Provided |
|------------------------------|--------------------|--|----------------|--------------------------|--------|-------------------|
| l Required Courses | DMP4800E | Individual Study | | Winter through Summer | 10 | |
| | DMP2000E | Disaster Management Policies A: from Regional and infrastructure Aspect | leda | Winter | 2 | |
| | DMP2010E | Disaster Management Policies B: from Urban and Building Aspect | Ando | Winter | 2 | |
| | DMP2800E | Hydrology | Koike | Fall through Winter | 2 | |
| | DMP2810E | Hydraulics | Huang | Fall through Winter | 2 | |
| II Recommended Courses | DMP2820E | Basic Concepts of Integrated Flood Risk Management (IFRM) | Takeuchi | Fall through Winter | 2 | 16/20 |
| | DMP2870E | Urban Flood Management and Flood Hazard Mapping | Tanaka | Fall through Spring | 2 | 16/20 |
| | DMP3810E | Flood Hydraulics and River Channel Design | Fukuoka | Fall through Winter | 2 | |
| | DMP3820E | Mechanics of Sediment Transportation and Channel Changes | Egashira | Fall through Winter | 2 | 30/34 |
| | DMP3840E | Control Measures for Landslide & Debris Flow | Kondo | Fall through Winter | 2 | |
| | DMP3870E | River Ecohydraulics | Kibler | Fall through Winter | 2 | |
| III Elective Courses | DMP1800E | Computer Programming | Sayama | Fall through Winter | 1 | |
| | DMP2890E | Basic Practice on Flood Forecasting & Inundation Analysis | Sayama | Fall through Spring | 1 | |
| | DMP3802E | Advanced Practice on Flood Forecasting & Inundation Analysis | Yorozuya | Fall through Spring | 1 | |
| | DMP3900E | Site Visit of Water-related Disaster Management Practice in Japan | Kibler | Fall through Summer | 1 | |
| | | * Selected Topics in Policy Studies I-IV | | | | |
| Notes: | · | · | | | | · |
| 1. Graduation Requi | rements: Students | s must complete a minimum of 30 credits, 16 of which must cor | me from Catego | ry II. | | |
| 2. Courses offered in | n the Program are | e subject to change. | | | | |
| 3. * Course Number, | Instructor, and Te | rm for the course will be announced later when the course is offer | ed. | | | |

Table 2-2List of courses

| Lecturer | Affiliation | Lecture |
|--|--|---|
| University | | |
| Prof. Shoichi Ando | CDIDC | Disaster Management Policies B: |
| 安藤 尚一 | GRIPS | from Urban and Building Aspect |
| Prof. Hitoshi Ieda | GRIPS | Disaster Management Policies A: from |
| 家田 仁 | 61115 | Regional and Infrastructure Aspect |
| Prof. Guangwei Huang | Sophia University | Hydraulics |
| 黄光偉 | | |
| Prof. Taikan Oki | University of Tokyo | Basic Concepts of IFRM |
| 沖 大幹 | | - |
| Prof. Shigenobu Tanaka | Kyoto University | Urban Flood Management and |
| 田中 茂信 | | Flood Hazard Mapping Urban Flood Management and |
| Prof. Toshihiko Sugai 須貝 俊彦 | University of Tokyo | Urban Flood Management and Flood Hazard Mapping |
| Prof. Haruo Hayashi | Disaster Prevention Research | Urban Flood Management and |
| 林 春男 | Institute, Kyoto University | Flood Hazard Mapping |
| Prof. Shoji Fukuoka | | Flood Hydraulics and Sediment |
| · · · · · · · · · · · · · · · · · · · | Chuo University | Transport |
| Prof. Katsuo Sasahara | | Control Measures for Landslide & Debris |
| 笹原 克夫 | Kochi University | Flow |
| Prof. Tetsuya Sumi | | D' - Fach des l'es |
| 角哲也 | Kyoto University | River Ecohydraulics |
| Private sectors, and others | | |
| Mr. Masayuki Watanabe | Institute for international, social | |
| | | Basic Concepts of IFRM |
| 渡辺 正幸 | development & cooperation | Basic Concepts of IFRM |
| Mr. Masahiro Imbe | development & cooperation Association for Rainwater Storage and | Urban Flood Management and |
| Mr. Masahiro Imbe 忌部 正博 | development & cooperation | Urban Flood Management and Flood Hazard Mapping |
| Mr. Masahiro Imbe 忌部 正博 Dr. Koichi Kondo | development & cooperation Association for Rainwater Storage and | Urban Flood Management and Flood Hazard Mapping Control Measures for Landslide & |
| Mr. Masahiro Imbe 忌部 正博 Dr. Koichi Kondo 近藤 浩一 | development & cooperation Association for Rainwater Storage and Infiltration Technology | Urban Flood Management and Flood Hazard Mapping Control Measures for Landslide & Debris Flow |
| Mr. Masahiro Imbe 忌部 正博 Dr. Koichi Kondo 近藤 浩一 Dr. Yoshihumi Hara | development & cooperation Association for Rainwater Storage and Infiltration Technology | Urban Flood Management and Flood Hazard Mapping Control Measures for Landslide & Debris Flow Control Measures for Landslide & |
| Mr. Masahiro Imbe 忌部 正博 Dr. Koichi Kondo 近藤 浩一 Dr. Yoshihumi Hara 原 義文 | development & cooperation Association for Rainwater Storage and Infiltration Technology Sabo Technical Center | Urban Flood Management and Flood Hazard Mapping Control Measures for Landslide & Debris Flow Control Measures for Landslide & Debris Flow |
| Mr. Masahiro Imbe忌部 正博Dr. Koichi Kondo近藤 浩一Dr. Yoshihumi Hara原 義文Dr. Kazuyuki Takanashi | development & cooperation Association for Rainwater Storage and Infiltration Technology Sabo Technical Center | Urban Flood Management and Flood Hazard Mapping Control Measures for Landslide & Debris Flow Control Measures for Landslide & Debris Flow Control Measures for Landslide & |
| Mr. Masahiro Imbe 忌部 正博 Dr. Koichi Kondo 近藤 浩一 Dr. Yoshihumi Hara 原 義文 Dr. Kazuyuki Takanashi 高梨 和行 | development & cooperation Association for Rainwater Storage and Infiltration Technology Sabo Technical Center Japan Sabo Association Asia Air Survey Co., Ltd. | Urban Flood Management and Flood Hazard Mapping Control Measures for Landslide & Debris Flow Control Measures for Landslide & Debris Flow Control Measures for Landslide & Debris Flow |
| Mr. Masahiro Imbe忌部 正博Dr. Koichi Kondo近藤 浩一Dr. Yoshihumi Hara原 義文Dr. Kazuyuki Takanashi | development & cooperation Association for Rainwater Storage and Infiltration Technology Sabo Technical Center Japan Sabo Association | Urban Flood Management and Flood Hazard Mapping Control Measures for Landslide & Debris Flow Control Measures for Landslide & Debris Flow Control Measures for Landslide & |
| Mr. Masahiro Imbe 忌部 正博 Dr. Koichi Kondo 近藤 浩一 Dr. Yoshihumi Hara 原 義文 Dr. Kazuyuki Takanashi 高梨 和行 Dr. Ryosuke Tsunaki | development & cooperation Association for Rainwater Storage and Infiltration Technology Sabo Technical Center Japan Sabo Association Asia Air Survey Co., Ltd. Sabo Technical Center | Urban Flood Management and Flood Hazard Mapping Control Measures for Landslide & Debris Flow Control Measures for Landslide & Debris Flow Control Measures for Landslide & Debris Flow |
| Mr. Masahiro Imbe 忌部 正博 Dr. Koichi Kondo 近藤 浩一 Dr. Yoshihumi Hara 原 義文 Dr. Kazuyuki Takanashi 高梨 和行 Dr. Ryosuke Tsunaki 綱木 亮介 | development & cooperation Association for Rainwater Storage and Infiltration Technology Sabo Technical Center Japan Sabo Association Asia Air Survey Co., Ltd. | Urban Flood Management and Flood Hazard Mapping Control Measures for Landslide & Debris Flow Control Measures for Landslide & Debris Flow Control Measures for Landslide & Debris Flow Control Measures for Landslide & |
| Mr. Masahiro Imbe 忌部 正博 Dr. Koichi Kondo 近藤 浩一 Dr. Yoshihumi Hara 原 義文 Dr. Kazuyuki Takanashi 高梨 和行 Dr. Ryosuke Tsunaki 綱木 亮介 Dr. Tadahiko Sakamoto | development & cooperation Association for Rainwater Storage and Infiltration Technology Sabo Technical Center Japan Sabo Association Asia Air Survey Co., Ltd. Sabo Technical Center NIPPON KOEI CO., LTD. | Urban Flood Management and Flood Hazard Mapping Control Measures for Landslide & Debris Flow Control Measures for Landslide & Debris Flow Control Measures for Landslide & Debris Flow Control Measures for Landslide & Debris Flow Dam Special Lecture |
| Mr. Masahiro Imbe 忌部 正博 Dr. Koichi Kondo 近藤 浩一 Dr. Yoshihumi Hara 原 義文 Dr. Kazuyuki Takanashi 高梨 和行 Dr. Ryosuke Tsunaki 綱木 亮介 Dr. Tadahiko Sakamoto 坂本 忠彦 Dr. Nario Yasuda 安田 成夫 | development & cooperationAssociation for Rainwater Storage and Infiltration TechnologySabo Technical CenterJapan Sabo AssociationAsia Air Survey Co., Ltd.Sabo Technical CenterNIPPON KOEI CO., LTD.Japan Dam Engineering Center | Urban Flood Management and Flood Hazard Mapping Control Measures for Landslide & Debris Flow Control Measures for Landslide & Debris Flow Control Measures for Landslide & Debris Flow |
| Mr. Masahiro Imbe 忌部 正博 Dr. Koichi Kondo 近藤 浩一 Dr. Yoshihumi Hara 原 義文 Dr. Kazuyuki Takanashi 高梨 和行 Dr. Ryosuke Tsunaki 綱木 亮介 Dr. Tadahiko Sakamoto 坂本 忠彦 Dr. Nario Yasuda 安田 成夫 Cabinet Office, NILLIM, PWR | development & cooperation Association for Rainwater Storage and Infiltration Technology Sabo Technical Center Japan Sabo Association Asia Air Survey Co., Ltd. Sabo Technical Center NIPPON KOEI CO., LTD. Japan Dam Engineering Center | Urban Flood Management and Flood Hazard Mapping Control Measures for Landslide & Debris Flow Control Measures for Landslide & Debris Flow Control Measures for Landslide & Debris Flow Control Measures for Landslide & Debris Flow Dam Special Lecture |
| Mr. Masahiro Imbe 忌部 正博 Dr. Koichi Kondo 近藤 浩一 Dr. Yoshihumi Hara 原 義文 Dr. Kazuyuki Takanashi 高梨 和行 Dr. Ryosuke Tsunaki 綱木 亮介 Dr. Tadahiko Sakamoto 坂本 忠彦 Dr. Nario Yasuda 安田 成夫 Cabinet Office, NILIM, PWR Dr. Taketo Uomoto | development & cooperation Association for Rainwater Storage and Infiltration Technology Sabo Technical Center Japan Sabo Association Asia Air Survey Co., Ltd. Sabo Technical Center NIPPON KOEI CO., LTD. Japan Dam Engineering Center Public Works Research Institute | Urban Flood Management and Flood Hazard Mapping Control Measures for Landslide & Debris Flow Control Measures for Landslide & Debris Flow Control Measures for Landslide & Debris Flow Control Measures for Landslide & Debris Flow Dam Special Lecture |
| Mr. Masahiro Imbe 忌部 正博 Dr. Koichi Kondo 近藤 浩一 Dr. Yoshihumi Hara 原 義文 Dr. Kazuyuki Takanashi 高梨 和行 Dr. Ryosuke Tsunaki 綱木 亮介 Dr. Tadahiko Sakamoto 坂本 忠彦 Dr. Nario Yasuda 安田 成夫 Cabinet Office, NILLIM, PWR Dr. Taketo Uomoto 魚本 健人 | development & cooperation Association for Rainwater Storage and Infiltration Technology Sabo Technical Center Japan Sabo Association Asia Air Survey Co., Ltd. Sabo Technical Center NIPPON KOEI CO., LTD. Japan Dam Engineering Center Public Works Research Institute (PWRI) | Urban Flood Management and Flood Hazard Mapping Control Measures for Landslide & Debris Flow Control Measures for Landslide & Debris Flow Control Measures for Landslide & Debris Flow Control Measures for Landslide & Debris Flow Dam Special Lecture Dam Special Lecture Special Lecture |
| Mr. Masahiro Imbe 忌部 正博 Dr. Koichi Kondo 近藤 浩一 Dr. Yoshihumi Hara 原 義文 Dr. Kazuyuki Takanashi 高梨 和行 Dr. Ryosuke Tsunaki 綱木 亮介 Dr. Tadahiko Sakamoto 坂本 忠彦 Dr. Nario Yasuda 安田 成夫 Cabinet Office, NILIM, PWR Dr. Taketo Uomoto | development & cooperation Association for Rainwater Storage and Infiltration Technology Sabo Technical Center Japan Sabo Association Asia Air Survey Co., Ltd. Sabo Technical Center NIPPON KOEI CO., LTD. Japan Dam Engineering Center Public Works Research Institute | Urban Flood Management and Flood Hazard Mapping Control Measures for Landslide & Debris Flow Control Measures for Landslide & Debris Flow Control Measures for Landslide & Debris Flow Control Measures for Landslide & Debris Flow Dam Special Lecture Dam Special Lecture |

 Table 2-3
 List of Lecturers (positions as of that time)

| ICHARM Prof. Toshio Koike | Hydrology, |
|---|---|
| 小池 俊雄 | Master's Thesis |
| Prof. Kuniyoshi Takeuchi | Basic Concepts of IFRM, |
| 竹内 邦良 | Master's Thesis |
| Prof. Shinji Egashira | Mechanics of Sediment Transportation and River Change, |
| 江頭 進治 | Master's Thesis |
| Mr. Minoru Kamoto | Urban Flood Management and Flood Hazard Mapping, |
| 加本 実 | Master's Thesis |
| Mr. Yoichi Iwami 岩見 洋一 | River Ecohydraulics |
| Assoc. Prof. Takahiro Sayama 佐山 敬洋 | Computer Programming, Basic Practice on Flood Forecasting & Inundation Analysis, Advanced Practice on Flood Forecasting & Inundation Analysis, Master's Thesis |
| Assoc. Prof. Atsuhiro Yorozuya 萬矢 敦啓 | Hydraulics, Basic Practice on Flood Forecasting & Inundation Analysis, Advanced Practice on Flood Forecasting & Inundation Analysis, Master's Thesis |
| Assoc. Prof. Kelly Kibler | River Ecohydraulics, Site Visit of Water-related Disaster Management Practice in Japan, |
| Dr. Kwak Young Joo 郭 栄珠 | Basic Practice on Flood Forecasting & Inundation Analysi Advanced Practice on Flood Forecasting & Inundation Analysis, Master's Thesis |
| Dr. Akira Hasegawa 長谷川 聡 | Computer Programming, Master's Thesis |
| Dr. Tomoki Ushiyama 牛山 朋來 | Computer Programming, Master's Thesis |
| Dr. GUSYEV MAKSYM | Basic Practice on Flood Forecasting & Inundation Analys Advanced Practice on Flood Forecasting & Inundation Analys Master's Thesis |
| Dr. Shrestha Badri Bhakta | Basic Practice on Flood Forecasting & Inundation Analys Advanced Practice on Flood Forecasting & Inundation Analysis |
| Dr. Yoshihiro Shibuo | Site Visit of Water-related Disaster Management Practice in Japan, |
| 渋尾 欣弘 | Master's Thesis |
| Assoc. Prof. Miho Ohara 大原 美保 | Master's Thesis |
| Assoc. Prof. Abdul Wahid Mohamed RASMY | Master's Thesis |
| Dr. Mamoru Miyamoto 宮本 守 | Master's Thesis |
| Dr. PERERA Duminda | Master's Thesis |
| Dr. LIU Tong | Master's Thesis |

Table 2-4 List of field trip sites

| Date | Site | Details | Cooperating office |
|---------------------------------|--|--|--|
| October 10 th (Fri) | Office of Urban Renaissance Agency (Takezono, Tsukuba-city), In and around Tsukuba Science City | Infiltration and storage facilities in Tsukuba | Project Planning Team, Project Department, Ibaraki Branch Office, Tokyo Metropolitan Area New Town Office, |
| | Tsukuba Science City | | Urban Renaissance Agency |
| October 29 th (Wed) | Tone Water Transfer Canal System Reconstruction and Management Office, Japan Water Agency | Roles of Tone Ozeki Weir | Tone Transfer Canal System Reconstruction and Management Office, Japan Water Agency |
| October 30 th (Thu) | Kinugawa Integrated Dam Control Office | Dam network in the upper Kinugawa River | Kinugawa Integrated Dam Control Office, |
| | Kawaji Dam | Observation of arch dam | Kanto Regional Development Bureau, |
| | Yunishigawa Dam | Observation of concrete gravity dam | MLIT |
| October 31 st (Fri) | Sabo project in the Inari River (Nikko) | Sabo project in the Inari River (Nikko) | Nikko Sabo Office, Kanto Regional Development Bureau, MLIT |
| | Sabo project in Ashio | Sabo project in Ashio | Watarase River Office, Kanto Regional Development Bureau, MLIT |
| November 27 th (Thu) | Geospatial Information Authority of Japan (GSI) | Disaster management projects by GSI Basic map information Digital national base map | Geospatial Information Authority of Japan |
| December 17 th (Wed) | Wide Area Water Control Office/ Disaster Management Office, Kanto Regional Development Bureau | Flood forecast/warning systems in Japan Collection and communication of flood information | River Department/ Planning Department, Kanto Regional Development Bureau, MLIT |
| December 18 th (Thu) | Kawawa Retarding Basin | Flood countermeasures in Kanagawa Prefecture (integrated flood control project) | River Division 1, Yokohama Kawasaki Flood Control Office, Kanagawa Prefectural Government |

| December 19 th (Fri) January 23 rd (Fri) | Onmawashi Park Regulating Reservoir Japan Meteorological Agency (JMA) National Research Institute for Earth Science and Disaster | Meteorological services of Japan, etc. Disaster prevention research by NIED | Engineering Division, Kawasaki Flood Control Center, Yokohama Kawasaki Flood Control Office, Kanagawa Prefectural Government Japan Meteorological Agency (JMA) National Research Institute for Earth Science and Disaster Prevention |
|---|--|--|---|
| March 15 th (Sat) | Prevention (NIED) Ishinomaki City | Progress in restoration and rehabilitation from Great East Japan Earthquake | (NIED) |
| April 23 rd (Thu) | Shinanogawa-Karyu (Shinano River Downstream) River Office | Outline of flood disasters and past disasters in the Shinano River Basin (torrential rain in July 2011, torrential rain in July 2004, etc.) | Shinanogawa-Karyu (Shinano River Downstream) River Office, River Planning Division, River Department, Hokuriku Regional Development Bureau, MLIT |
| | Ohkouzu Diversion Channel | [Observation] Ohkouzu Museum, Ohkouzu Movable Weir, mouth of the diversion channel | Shinano River Office, Hokuriku Regional Development Bureau, MLIT |
| April 24 th (Fri) | Sagurigawa Dams | [Observation] Structure of rockfill dams Roles of Sagurigawa Dam in flood control | Sagurigawa Dam Control Office, Hokuriku Regional Development Bureau, MLIT |
| May 27 th (Wed) | Kinki Regional Development Bureau | Damage from and response to Typhoon No. 18 Flood forecasting | River Planning Division, River Department, Kinki Regional Development Bureau, MLIT |
| May 28 th (Thu) | Yodogawa Museum Field visit in the Yodo River Katsura River (Koga Bridge), Arashiyama (Togetsukyo Bridge) | Outline of the Yodo River Basin Super levee, machines for disaster countermeasures, etc. [Observation] Damaged spots due to Typhoon No. 18 | Yodo River Office, Kinki Regional Development Bureau, MLIT |

| May 29 th (Fri) | Yodogawa Integrated Dams Control Office | Outline of dams under the jurisdiction | Yodogawa Integrated Dams Control Office, Kinki Regional |
|-----------------------------|---|---|---|
| | Amagase DamDam operation at the time of TyphoonDepartmentNo. 18 | Development Bureau, MLIT | |
| | Lake Biwa River Office | Description of work contents and observation of overfall weir, Otsu Diversion Channel and Aqua Biwa | Lake Biwa River Office, Kinki Regional Development Bureau, MLIT |
| June 12 th (Fri) | Kokai River, Hakojima Retarding Basin, Kuroko Station | Visit to the retarding basin and water-level observation station | Planning Section of Shimodate River Office, Kanto Regional Development Bureau, MLIT |

2.2.4 Studying and Living Environment

As is usual in universities, lesson time is divided into credits of 90 minutes. Table 2-5 shows the daily timetable. Students stay at JICA Tsukuba (Kouyadai, Tsukuba, Ibaraki) and commute to classes on the JICA bus.

As was the case last year, in the first half of the course from October to March there is an

| 1 st period | 9:00-10:30 |
|------------------------|-------------|
| 2 nd period | 10:45-12:15 |
| 3 rd period | 13:15–14:45 |
| 4 th period | 15:00–16:30 |

"Nicchoku" (officer-of-the-day) system, with the students participating in turn; the student assigned as the Nicchoku for the day performs tasks such as taking attendance, cleaning whiteboards after classes, making sure doors and windows are locked and lights are turned off, and writing a simple report on the day's results on a "Nicchoku Sheet" (one page of A4 sized paper). In the second half of the course, from April to September, which mainly consists of individual study, students take turns on a weekly basis, checking attendance and producing a weekly summary report.

2.3 Master's Thesis

As mentioned above, this course is characterized by its "Problem Solving-Oriented" nature, which aims to allow students think and solve problems rather than forcing them to study. In accordance with this objective, students are required, for their master's thesis on this course, to study themes related to solving problems in their own countries. We hope to develop people with the ability to create comprehensive plans for the reduction of damage from water-related disasters and to promote problem solving in the home countries of our students when they return there.

Therefore, immediately after the course starts, we held an "Inception Report" presentation in which students explained the water related problems in their home countries, gave information concerning the areas in which they were planning to study for their master's theses, and described the tasks required for the performance of projects. Following this, ICHARM supervisors and students discussed themes for study, and students started working on their own study themes even before they had completed most of their lectures and exercises. The deadline for submitting master's theses was late August 2015, and submission was followed by acceptance examinations in GRIPS to determine whether master's degrees could be awarded.

Chapter 3: 2014–2015 Activity Report



Group photo taken at the GRIPS (September 17, 2015)

(See the attachment for more photos. Position titles are effective as of the date when each photo was taken.)

ICHARM implemented the Water-related Disaster Management Course of Disaster Management Policy Program (JICA training name "FLOOD DISASTER MITIGATION") over a period of around one year from October 2, 2014, to September 17, 2015, as a joint program with the Japan International Cooperation Agency (JICA) and the National Graduate Institute for Policy Studies (GRIPS).

The goal of this course is to improve participants' capability to practically manage problems related to water-related disasters on a local level and to eventually contribute to socioeconomic or environmental improvement at a national level.

The course has several specific features, as follows. Students can earn a master's degree in one year. The training is oriented toward problem solving in order to improve the students' ability to propose solutions to actual problems in their home countries. The course focuses on actual tasks rather than theory.

There were 13 students this year: one each from Bangladesh, Columbia, Fiji, and Myanmar, two each from India, Pakistan, and Sri Lanka, and three from Kenya. These 13 students all successfully passed their thesis examinations, earned their master's degree in Disaster Management, and returned to their home countries.

The course formally started on October 1, 2014, with a course orientation meeting held at JICA.

On October 2, the entrance ceremony was held by GRIPS at the GRIPS building in Roppongi, Tokyo. On October 3, the opening ceremony was held at PWRI with the attendance of officials from PWRI (Vice President Fujisawa, Director of General Affairs Department Umehara), ICHARM (Director

Takeuchi, Deputy Director Suzuki, Chief Researcher Kamoto, Head Tadokoro, Chief Staff Shirai), JICA Tsukuba (Director General Kimura, Director Kikuchi, former Director Kawasumi, Officer Suzuki, Training Coordinator Yamada) and GRIPS (Prof. Ando). Welcome speeches were made by participants, and Mr. NAVARATHINAM Kirushnarupan of Sri Lanka spoke in return on behalf of the students.

The first half of this one year course consisted mainly of lectures and exercises related to water-related disasters, and in the second half, students spent a long period working on their individual studies. The students also went on field trips in order to learn from the actual locations where Japan's flood countermeasures are implemented.

The instructors on the course included not only researchers at ICHARM but also those at PWRI, NILIM, and universities in Japan involved in leading edge research in various fields of study connected with water-related disasters.

<Lectures/Exercises (October to December)> (positions as of that time)

Lectures the students took included the Basic Concepts of Integrated Flood Risk Management (IFRM), which is indispensable knowledge for students of a master's course learning how to cope with flood disasters. Prof. Kuniyoshi Takeuchi of ICHARM, Prof. Taikan Oki of the University of Tokyo, and Mr. Masayuki Watanabe, president of the Institute for International Development and Peace, Inc., lectured the students on the basic concepts of flood disaster control and global warming.

At the same time, lectures on Hydraulics were delivered to teach the students the basics of hydraulics, which is also an essential subject for the course. Associate Prof. Atsuhiro Yorozuya of ICHARM delivered a refresher course on calculus, and Prof. Huang Guangwei of Sophia University delivered basic lectures. Then, hydraulic exercises and discharge observation exercises were conducted by Assoc. Prof. Yorozuya.

In addition, Professor Shoji Fukuoka of Chuo University and gave lectures under the title "Flood Hydraulics and River Channel Design" teaching the basic principles of flood flow and sediment transport. These lectures were followed by lectures on "Mechanics of Sediment Transportation and River Changes" by Professor Shinji Egashira of ICHARM.

Lectures on "Hydrology" by Prof. Toshio Koike (ICHARM) were given from October to December, and the students were lectured on basin-wide water circulation/hydrological processes, field observations/remote sensing, and water resources management.

In addition, lectures under the title "Urban Flood Management and Flood Hazard Mapping" were given as more practical lessons. Specifically, Prof. Shigenobu Tanaka (Kyoto University) and Chief Researcher Minoru Kamoto (ICHARM) lectured on Japanese disaster prevention systems, river information systems and evacuation. Furthermore, Prof. Haruo Hayashi (Kyoto University) provided a lecture on disaster psychology, and Prof. Toshihiko Sugai (University of Tokyo) gave a lecture on geomorphology, an important topic for understanding flood-prone areas.

Also, ICHARM researchers started offering various exercises.

In the "Basic Practice on Flood Forecasting & Inundation Analysis" exercise, the students were provided with lectures and exercises on the following topics: GIS by Research Specialist Young Joo Kwak, rainwater runoff inundation model (RRI model) by Assoc. Prof. Takahiro Sayama, Integrated Flood Analysis System (IFAS) by Researcher Badri Bhakta Shrestha, and BTOP model by Research Specialist Maksym Gusyev.

In the "Computer Programming" exercises, Assoc. Professor Takahiro Sayama, Research Specialist Tomoki Ushiyama, and Research Specialist Akira Hasegawa provided instruction on numerical solutions using FORTRAN.

In mid November, when the students became used to the content of the study, chief researchers of ICHARM introduced to them possible research topics related to the projects for which they were responsible. This was intended to ensure that participants' understanding of ICHARM's research projects triggers them to begin thinking about the theme of own master's thesis and their questions to researchers of ICHARM about the research content. On November 10, joint lectures were held for the students of this course and those of the Earthquake Course and Tsunami/Earthquake Course of the Disaster Management Program along with field trips. In the morning, the students listened to a lecture by ICHARM Director Kuniyoshi Takeuchi at PWRI and then they visited the facilities of the dam hydraulic laboratory and river model experiment facility. In the afternoon, they moved to the Building Research Institute to see some experiment facilities and listen to another lecture.

On December 9, they visited a hydraulic experiment facility in Sakutani, Tsukuba city (Tsukuba Research Center of Pacific Consultants Co., Ltd.) to learn the basics of hydrology hands-on under the guidance of Assoc. Prof. Atsuhiro Yorozuya. The students conducted hydraulic experiments in groups.

Special lectures on dams were provided by Dr. Sakamoto (NIPPON KOEI CO., LTD.), who was once the president of PWRI, and Dr. Nario Yasuda (Japan Dam Engineering Center), who was once the deputy director of ICHARM in order for the students to learn the basics of dams before visiting the Tone River basin in late October.

<Lectures/Exercises (January to May)> (positions as of that time)

In the two weeks from January 26 to February 6, intensive lectures on "Disaster Management Policies A: from Regional and Infrastructure Aspect" and "Disaster Management Policies B: from Urban and Building Aspect" were delivered mainly by Prof. Ieda (the University of Tokyo, GRIPS) and Prof. Ando (GRIPS). During this time, the students also took a study trip to Osaka and Kyoto.

From February to March, the lectures "Control Measures for Landslide & Debris Flow" were delivered.

In "Control Measures for Landslide & Debris Flow," Prof. Koichi Kondo (Director, Sabo Technical Center), Prof. Katsuo Sasahara (Kochi University), Permanent Councilor Yoshifumi Hara (Japan Sabo Association), Manager Ryosuke Tsunaki (Sabo Technical Center), Lecturer Kazuyuki Takanashi (Consultant, Asia Air Survey Co., Ltd.), and Group Leader Nobutomo Osanai (PWRI) gave lectures on the latest trends and technologies in erosion control.

In "River Ecohydraulics," Asso. Prof. Kelly Kibler (ICHARM), Prof. Tetsuya Sumi (Kyoto University) and Chief Researcher Yoichi Iwami (ICHARM) delivered lectures on river ecosystems and the impact of dams on river environments.

In the "Advanced Practice on Flood Forecasting & Inundation Analysis" exercise, the students engaged in exercises with more advanced content about GIS based on what they had learned from the exercises for "Basic Practice on Flood Forecasting & Inundation Analysis." In addition, each student selected the model that is closest in content to his/her master's thesis from among RRI, IFAS or BTOP, and intensively studied the selected model.

On April 24 during our visit to the midstream area of the Shinano River, the students were introduced to aDcp (acoustic Doppler current profilers) observation equipment, and performed exercises on discharge observation using the float observation method and a radio current meter in the Shinano River near Shinanogawa Riverside Park, located in Ojiya City, Niigata Prefecture, under the guidance

of Asso. Prof. Yorozuya and Researcher Kudo (ICHARM). Although it was the first observation for many of the students and the exercise was conducted in cold temperatures, each group showed a keen interest in the exercise.

In February, a special lecture was provided by PWRI President Uomoto on "Importance of Maintenance for Sustainable Concrete Structures."

<Field trips and exercises>

With the support of local offices of the Ministry of Land, Infrastructure, Transport and Tourism (MLIT) and local governments, there were field trips to various flood control facilities in Japan enabling students to acquire clues to solving the problems presented by water-related disasters in their various countries.

On October 10, the students visited a newly developed area in Tsukuba city to observe storm water storage and infiltration facilities. With the cooperation of the Ibaraki Branch Office of the Urban Renaissance Agency, after being given an overview at the office, we visited a reservoir and an infiltration facility in the vicinity of Tsukuba Science City. From October 29 to 31, we visited a few sites in the river basins of the Tone River and Kinu River to observe case examples of flood countermeasures in non-urban areas, especially dams to which flood control technologies are applied using the topographical feature of a rapid river. On the 29th, with the cooperation of the Tone Canal Management and Construction Office of Japan Water Agency, the students took a close look at the Tone Barrage, which were built to supply irrigation water for areas in the middle reach of the Tone River and purify the Sumida River water. They were curious about river water purification and asked questions. On the following day, October 30, we went on a field trip to learn about the effective operation of dams in the Kanto region with the cooperation of the Kinugawa Integrated Dam Control Office, MLIT. After they received explanations of the outline of the four dams in the upstream area of the river and their operational coordination at the Office, they were brought to the Kawaji Dam and Yunishigawa Dam. It was a valuable visit as they were able to observe inside the dam body. On the last day of the 31st, we visited erosion control sites in the Inari River and Ashio area with the cooperation of the Nikko Sabo Office and Watarase River Office. They were awestruck by the grandeur of the slit-type erosion control facility in the Inari River when they were able to go down very close to the facility. In the Ashio area, after being welcomed by Japan's largest class of erosion control weir, they heard a lecture on the sediment control works with mock-up display models at the Akagane Shinsui Park and then visited an actual site where hillside works are being carried out. Additionally, they went to the Ashio Environment Study Center, where they learned that pollution originating in the Ashio copper mine was once a very serious social and environmental issue in the area, and that Japan's prosperity today has resulted from overcoming such problems. The students appeared to realize the importance of erosion control projects all over again after the course of this one day.

Over the period from December 16 to 18, a study tour was conducted with primary emphasis on flood control in urban rivers. The students were first given lectures at the Kanto Regional Development Bureau on flood forecasting/warning and on X-band MP radar with an explanation on differences between it and C-band. On December 17, they went on a field trip to observe the comprehensive flood control measures in an urban river basin with the help and guidance of Executive Director Masahiro Imbe of the Association for Rainwater Storage and Infiltration Technology and the Kanagawa prefectural government. Specifically, we visited the Tsurumi River Retarding Basin, the Kirigaoka Retarding Pond, the Kawawa Retarding Basin, Onmawashi Park Underground Reservoir, and the houses of local residents who had installed rainwater infiltration systems on their properties. The area along the Tsurumi River was rapidly urbanized after the war; learning about the flood measures

implemented there was thought to prove useful in implementing flood control measures in major Asian cities where populations are still increasing. In particular, in the Kawawa Retarding Basin, we learned that there is a storage facility underneath a subway line depot. We were strongly reminded of the importance of intersectoral collaboration, such as between rivers and railroads, when implementing flood control measures in urban areas where there is scarcity of land for structural measures. There are growing concerns about the recent frequent occurrence of localized short-term heavy rainfall caused by global warming, and the students understood the importance of providing storage facilities in urban areas to cope with such rainfall attacks. On December 18, they visited the Japan Meteorological Agency (JMA) and were given an overview of the meteorological services and methods of forecasting, and then they visited the forecasting room. They were informed of the fact that JMA, MLIT and prefectural governments work closely together to forecast river floods.

On March 15, the students went on a study tour to Ishinomaki city, which suffered tremendous damage from the Great East Japan Earthquake. The city has been cleaned of rubble from the disaster, but it was a precious experience for them to actually be at a disaster site and think about how fierce the tsunamis were and how the survivors acted during the catastrophe, in addition to reading articles by survivors and watching documentary videos beforehand.

On April 3, we visited the Fukuoka Weir. It was built to secure irrigation water, so this visit provided an opportunity to learn about irrigation technologies in addition to those for flood control. We were also able to show the students the beautiful nature of Japan as the sakura season was in full swing.

From April 23 to 25, we visited the midstream area of the Shinano River and conducted discharge observation exercises. On the 23rd, the students were given an overview of the flood countermeasures at the Shinanogawa-Karyu River Office of MLIT, and then they moved to the Ohkouzu Diversion Channel where they learned the history of the floods and countermeasures in the Shinano River and observed the new and former movable weirs to understand roles of the Ohkouzu Diversion Channel, a key facility for flood countermeasures in the Shinano River. On the 24th, we visited the Sagurigawa Dam, and after hearing a lecture on the structure of a rockfill dam, the students observed the dam body. As mentioned earlier, the students participated in discharge observation in the Shinano River near the Shinanogawa Riverside Park in Ojiya city.

Over the period from May 27 to 30, a study tour to the Kinki region was conducted. Its purpose was for students to learn about flood control measures in the Yodo River Basin, which has developed over the years using abundant water resources derived from Lake Biwa, and to learn about the impact of and administrative bodies' response to Typhoon No. 18 which brought record rainfall in September 2013. First, we visited the Kinki Regional Development Bureau of MLIT, to get an overview of the typhoon and damages within the jurisdiction. It was explained to the students that even though Typhoon No. 18 brought record precipitation and wreaked enormous damage on every corner of Japan, quite a few areas were able to avert damage thanks to countermeasures constructed after the typhoon damage in 2004, and expansion of damage was able to be avoided through collaborative operations of a group of dams in the Yodo River system and operation of the Setagawa Weir. On the following two days, we visited the field offices and areas damaged by the typhoon and were provided with detailed descriptions. On the final day, the students visited the Lake Biwa Museum and the Lake Biwa Canal Museum to learn about the rich culture in the Yodo River Basin. During this study tour, the students enthusiastically attended the observation program and actively asked questions to the personnel on site, of which some were related to the themes of their own master's theses.

On June 12, the students visited the Hakojima Retarding Basin of the Kokai River to learn the roles and functions of a retarding basin in general. They were also led to the Kuroko station and given a short lecture about how to measure water levels. In the afternoon, they visited the Ninomiya Sontoku Museum in Moka city, Tochigi prefecture. This visit was very beneficial for them because understanding Sontoku's philosophy of "Hotoku Shiso" helps them realize the importance of developing an affluent society through the cooperation of many people and the importance of self-help, mutual help, and public help. Every year, ICHARM offers the "ICHARM Sontoku Award" through mutual voting among the students to honor the student who has contributed the most to fellow students and this course. On July 5, we observed the Flood Fighting Drill sponsored by the city government of Tsukuba. The students observed a variety of flood fighting methods and were amazed at the fact that such a drill is performed every year.

Additional study tours were made to research institutes in Tsukuba city. On November 27, the students visited the Geospatial Information Authority of Japan, where they were given an overview of their activities and research results related to the Great East Japan Earthquake. On January 23, they visited the National Research Institute for Earth Science and Disaster Prevention, where they learned about satellite rainfall observation technology using X-band MP radars and took a close look at a large laboratory for rainfall experiments.

<Master's thesis>

For students writing their master's thesis, ICHARM researchers interviewed each of the students individually to find out which aspects they wished to research and supported them in what paths to take in their research in order to resolve water-related disasters in their respective countries. First of all, on October 17, the students presented their inception reports. Then, the students and the researchers discussed the process of the students' master thesis research to determine which ICHARM researcher each student should work with on their own thesis research and they narrowed down their research themes.

For three days from January 6 to 8, we invited a lecturer from the GLM Institute to provide a practice session on "Project Cycle Management." This subject aimed to teach students to illustrate a problem in a tree structure, analyze it and prepare and set the schedule for measures against it. This is a very useful exercise as it helps students objectively analyze the problems faced by each student's home country and to determine the direction of their thesis research.

With the students' first interim thesis presentation being on January 23, they had a total of four presentations to give including the three ensuing on March 27, May 13 and July 8. These interim presentations not only provided the students with the opportunity to receive advice from ICHARM researchers, it also allowed them to see their fellow students' progress which motivated them to prepare theses of their own. On the final presentation day, August 12, Prof. Shoichi Ando (GRIPS) also attended the presentation and commented on each student's achievement in the past year.

The students in this course are also encouraged to deliver presentations and submit papers for journals as often as possible.

In this respect, the 3rd United Nations World Conference on Disaster Risk Reduction, held in March 2015, was a great opportunity for the students to present their research results. In fact, three students of this course, Mr. GONZALEZ ROJAS Jorge Andres of Columbia, Mr. SYED Mohd Faiz of India, and Mr. OTIENO George Chilli of Kenya, spoke in a public forum organized by GRIPS.

In this way, we intend to actively provide students with opportunities to present their research findings in order to motivate them in their work on their master's theses.

<Others>

Students actively participated in the "ICHARM R&D Seminar" presented by water disaster area specialists invited by ICHARM. Students were given a large number of opportunities to learn about the most recent trends and knowledge related to water disasters in both Japan and the wider world.

On April 6, a cherry blossom viewing party was held in the ICHARM facility grounds to help the students experience Japanese culture. They were enchanted by the view of the cherry blossoms beautifully in bloom.

On September 9, the Action Plans, which report how the results of training will be used once the students return home and what students will be involved with, were announced.

The closing ceremony for JICA training was held at JICA Tsukuba on September 16. During the ceremony, JICA Tsukuba Director Kimura, PWRI President Uomoto and GRIPS Prof. Ando made congratulatory remarks, after which JICA awarded the students with their program completion certificates. The Best Research Award, an award established jointly by GRIPS and PWRI for students who wrote the best master's theses, was given to Mr. OTIENO George Chilli of Kenya and Mr. SYED Mohd Faiz of India. Then, the ICHARM Sontoku Award, an award decided through mutual voting among the students that is granted to the student who has contributed the most to fellow students and this course, was presented to Mr. NAVARATHINAM Kirushnarupan of Sri Lanka by Advisor Takeuchi. Representing the students, Mr. VIRK Muhammad Irfan of Pakistan shared a few words of thanks to conclude the ceremony.

On September 17, the graduation ceremony was held at GRIPS. Prof. Ando, the program director, read out the name of each student, and the Dean of GRIPS presented a diploma to each of them on stage. The students then firmly shook hands with Prof. Takeuchi, taking their diplomas—the fruit of their year's study—with expressions on their faces showing great satisfaction.

Over the following days, the students left Japan for their respective homes.

Chapter 4: Master's Thesis

As noted above, Table 4-1 shows the main schedule relating to the master's theses this year.

| 2014 | 17 th October | Presentation on Inception Report |
|------|--|--|
| 2015 | 6 th -8 th January | Project Cycle Management exercise |
| | 23 rd January | 1 st Interim Presentation |
| | 27 th March | 2 nd Interim Presentation |
| | 13 th May | 3 rd Interim Presentation |
| | 3 rd July | Deadline of submission of the 1 st draft thesis |
| | 8 th July | 4 th Interim Presentation |
| | 24 th July | Deadline of submission of the 2 nd draft thesis |
| | 12 th August | Final Presentation |
| | 21 st August | Submission to GRIPS |

| Table 4-1 | Schedule relating to master's thesis |
|-----------|--------------------------------------|
|-----------|--------------------------------------|

This project is a one-year master's course, and as such students select their thesis themes in October or November, immediately after arriving in Japan and without waiting for the lectures and exercises to be completed. The principle of the project was for each student to be assigned an appropriate ICHARM teaching faculty member after ample time was taken to consider the various research areas of each ICHARM research specialist. A student and a supervisor were matched carefully. First, ICHARM researchers were divided into groups by area of research, the students were assigned to one of the groups according to their research interest. Then, a supervisor was selected for each student after thorough discussions.

The students performed their subsequent thesis writing while receiving individual supervision frequently.

There were four interim presentations in which students presented their own research in order to receive advice from ICHARM faculty and other students and also to allow them to get a sense of the other students' state of progress and foster an appropriate level of tension. One of our aims was also to improve the presentation skills of students by giving them several opportunities to stand up and present in front of other people.

The students worked on their master's theses with the assistance of Ms. Natsuko Suezawa, an English proofreader who intensively checked English in the master's theses during the two weeks in the middle of August, and finally submitted their master's theses to their supervisors or assistant supervisors on August 21. After their papers had been marked, all 13 students had successfully acquired a Master of Disaster Management.

Table 4-2 shows the title of each master's thesis and his or her main supervisor and assistant supervisor. Note that a synopsis of each thesis is planned to be collected in a separate report by GRIPS.

Working on their master's thesis allows students to not only increase their knowledge but to deepen their relationship with ICHARM, a process which serves to smooth communication channels between the agencies to which the students belong and ICHARM's research activities, thereby making research data easier to obtain. Establishing this sort of international network through students will greatly assist future ICHARM initiatives.

| Name (Call Name) | Торіс | Teaching Staff | | |
|-----------------------------------|--|--|--|--|
| Mr. BHUAYAN Md Abu Baker Siddique | Prediction of Morphological Changes in Jamuna River near Bahadurabad Area | Prof. Egashira | | |
| Mr. OTIENO George Chilli | Prediction of Sediment Transport processes in Nzoia River Using Rainfall Runoff Model | Asso. Prof. Yorozuya Mr. Kamoto | | |
| Mr. GONZALEZ ROJAS Jorge Andres | Flood Forecasting in Colombia Using Numerical Weather Prediction from WRF (ARW) | Dr. Ushiyama Dr Gusyev Dr. Shibuo | | |
| Mr. NAWAI Josefa | Flood and Drought Risk Assessment on Effectiveness of Proposed Infrastructures for Ba River Basin, Fiji | | | |
| Mr. ODHIAMBO Collins Otieno | Flood and Drought Management by Dams and Retardation Basin: A Case Study of Upper Ewaso Ngiro North River Basin | Prof Takeuchi Dr. Gusyev Dr. Hasegawa Dr. Perera* | | |
| Mr. NAVARATHINAM Kirushnarupan* | Assesment of the Proposed Dam for Flood and Drought Mitigation in the Lower Malwathoya Basin, Sri Lanka | | | |
| Mr. SHARMA Sanjay Kumar | ay Kumar Sensitivity for Hydrological Simulation from Topographic Data in Kulsi River Basin, India | | | |
| Mr. SYED Mohd Faiz | Comparative Analysis of Flood Forecasting Techniques Using RRI, HEC-RAS & Gauge-to-Gauge Correlation Method for Delhi, India | Asso. Prof. Ohara Asso. Prof. Sayama Asso. Prof. Rasmy Dr. Perera Dr. Kwak Dr. Shibuo | | |
| Ms. BARASA Betty Namulunda | Assessing Impacts of Land Use Changes on Flood Occurrence in Sosiani River Basin, Kenya | | | |
| Ms. Aye Aye Naing | Flood Inundation Analysis for Chindwin River Bansin by Using RRI Model, Myanmar | | | |
| Mr. CHEEMA Sohail Babar | Improvement of Applicability of Snow Hydrological Model by Using Correction Factor for Gilgit Basin, Pakistan | Prof. Koike Dr. Rasmy | | |
| Mr. VIRK Muhammad Irfan | Applicability of Satellite Rainfall Observation for Flood Forecasting in a Trans Boundary Basin Pakistan | Dr. Tsuda | | |
| Mr. VALLIPURAM Thavakkumar | Development of Comprehensive Flood Control Operation with Incorporated Inflow by Cascaded Small Tanks to Pavatkulam Reservoir, Sri Lanka | Dr. Miyamoto Asso. Prof. Rasmy Mr. Kamoto | | |

Table 4-2List of master's these

Chapter 5: Course Evaluation and Issues for Future Improvement

5.1 Course Evaluation

In order to identify points for improvement, this section analyzes the results of questionnaires on "the Course in General," which deals with the course period and design, and "the Course Specifics," which asks about lectures and exercises.

For the "Course in General," we analyzed the results of a questionnaire given to students during the JICA Evaluation Session on the final day of the course. For the "Course Specifics," we analyzed the results of questionnaires sporadically carried out by ICHARM.

5.1.1 Course in General

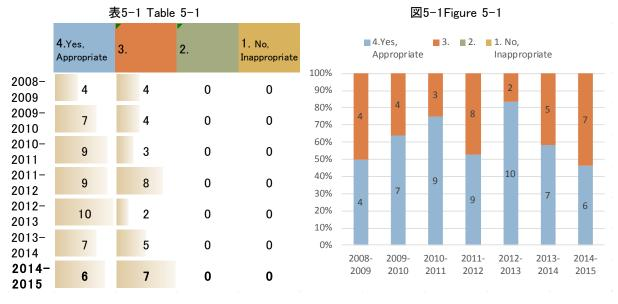
This year is the eighth year for the course, which began in 2007. Since the second year, a questionnaire with the same questions has been given to students every year, therefore allowing us to analyze the changes in students' evaluation over the past seven years, from the second year to the eighth. Although we pursued various questions in the questionnaire, our analysis focused on the following six questions:

- 1. Do you find the design of the program appropriate for you (your organization) to achieve the Program Objective?
- 2. Is the quality of lectures good enough for you to understand clearly?
- 3. Are you satisfied with the textbooks and materials used in the program?
- 4. Do you find the period of the program appropriate?
- 5. Do you find the number of participants in the program appropriate?
- 6. Do you think the knowledge and experience you have acquired through the program in Japan are useful?

Tables 5-1 to 6 in the following pages show the evaluation results for the above six items in the past seven years, while the breakdowns are shown in Figures 5-1 to 6.

1. あなたもしくは所属組織が案件目標を達成する上で、プログラムのデザインは適切であると思いますか。

Do you finde the dedsing of the program appropriate for you (your organization) to achieve the Program Objective?



2. 講義の質は高く、理解しやすかったですか。

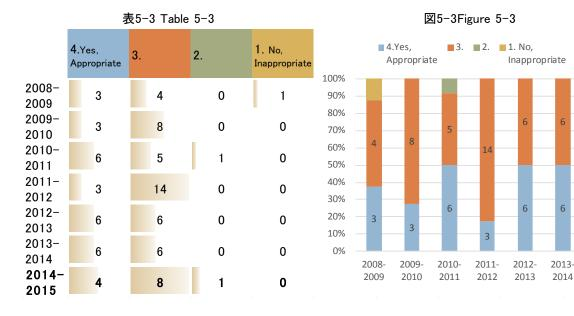
Is the quality of lectures good enough for you to understand clearly?

| 表5-2 Table 5-2 | | | | | | | | | | | |
|----------------|--|-------------------|----|----|----|--|-------------------------|----|--|--|--|
| | | Yes, propriate | 3. | | 2. | | 1. No, Inappropriate | | | | |
| 2008- 2009 | | 2 | | 6 | 0 | | 0 | 10 | | | |
| 2009- 2010 | | 4 | | 7 | 0 | | 0 | 7 | | | |
| 2010- 2011 | | 3 | | 9 | 0 | | 0 | 6 | | | |
| 2011- 2012 | | 3 | | 14 | 0 | | 0 | 4 | | | |
| 2012- 2013 | | 4 | | 8 | 0 | | 0 | 2 | | | |
| 2013- 2014 | | 6 | | 5 | 1 | | 0 | | | | |
| 2014- 2015 | | 5 | | 8 | 0 | | 0 | | | | |



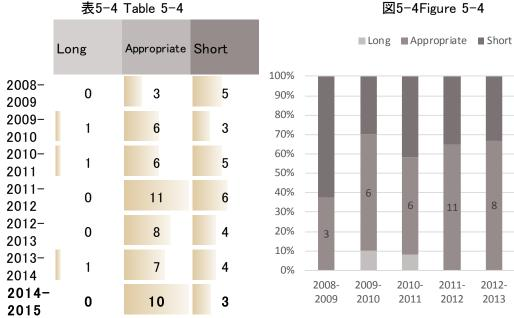
⊠5-2Figure 5-2

3. テキストや研修教材は満足するものでしたか。



Are you satisfied with the textbooks and materials used in the program?

4. 研修期間は適切でしたか。



Do you find the period of the program appropriate?

図5-4Figure 5-4

4

2014-

2015

2014-

2015

11

2011-

2012

8

2012-

2013

2013-

2014

6

2010-

2011

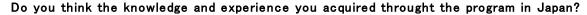


5. 本研修の参加者人数は適切と思いますか。



Do you find the number of participants in the program appropriate?

6. 本邦研修で得た日本の知識・経験は役立つと思いますか?



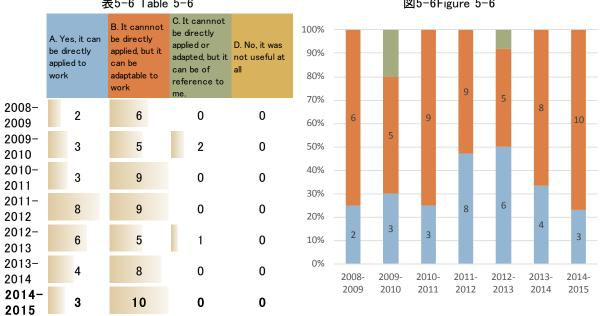




図5-6Figure 5-6

Table 5-1 and Figure 5-1 indicate an upward trend overall in participants giving improved evaluations of the design of the entire program over the period between the 2nd and 6th year, and that the evaluation for the 7th and 8th years slightly declined from the highest mark for the 6th year. The results of the questionnaire survey suggest that further improvement is required.

Table 5-2 and Figure 5-2 show that, on the one hand, the ratio of the answer "4. Yes, Appropriate" reached a high mark also this year, following the record high last year. This probably results from curriculum improvement every year. Intended for officials at the working level and not entirely focused on conceptual theories, this training course aims to provide a valuable curriculum for practical operations, but the participants work in the two different and specialized fields of civil engineering and meteorology. Also, applicable technologies and knowledge depend on the country. Given this background, the difficulty in establishing a practically useful curriculum stood out. We will continue developing and improving curriculum, carefully communicating with students and accommodating global needs in the field.

Table 5-3 and Figure 5-3 show that the evaluation given to the course texts and teaching materials this year show a slight decline from that of last year and the year before which was the highest in the past seven years. The main reason for this decline probably lies in how they are given to students. The texts and other materials are usually provided not in a book form but in a class-by-class style. Because learning materials are given to students in each class, they may have some difficulty capturing an overall image of what they need to learn, particularly in the initial stage. Since materials provided in this course are all high quality, we should improve the way they are given to students, such as given to them in a book form.

Table 5-4 and Figure 5-4 indicate that the students this year are mostly satisfied with the course period. This master's course is intended for officials of an administrative body at the working level, and therefore, with a system established for students to acquire a master's degree as quickly as possible, the course is designed for them to resume their duties as soon as possible so they can apply what they have learned in Japan to their jobs. As such, this one-year master's course is very tough on students. Nevertheless, many of them evaluated it as "Appropriate," a fact that implies that the students understand why the master's course is designed like it is.

Table 5-5 and Figure 5-5 indicate that all the students considered the number of participants (13) to be "Appropriate." Past questionnaire results, also in terms of scheduling lecturers, support that 10 to 12 students are considered to be just the right number. This number is also regarded to be the right number in terms of site visits and other aspects of the course on the organizer's part.

Lastly, the results are shown in Table 5-6 and Figure 5-6 for the most important question for this course as its emphasis is placed on application in the students' home countries: "Do you think the knowledge and experience you have acquired through the program in Japan are useful?" All participants chose either "A. Yes, it can be directly applied to work" or "B. Not directly, but it should prove useful," giving favorable evaluations to the course. The objective of this master's course for acquisition of practically useful knowledge and experience is considered to be by and large achieved. Looking ahead, it is necessary to continue to improve the training so that it can satisfy all students who spend a full year away from their families and home.

In conclusion, this year's evaluation fall short in reaching last year's, which is the highest level in the past seven years. We need to continue improving every aspect of this course in consideration of students' needs and global trends in the field.

5.1.2 Course Specifics

An anonymous questionnaire survey was taken of the students by ICHARM in April when most lectures were completed.

The questionnaire provided open-ended questions to obtain feedback, and the feedback that was considered especially important was categorized and summarized in Table 5-7 on the following page with responses from ICHARM. It happens every year that many students request more time for the practical exercises.

A possible outcome of the effort made by ICHARM to improve the conditions of daily life of students every year, there weren't many comments made about this aspect again this year.

Figure 5-7 Feedback from students and ICHARM'S proposed improvement in response to them.

Q1. Structure of the course curriculum (Schedule, Lecture to add, etc.) Feedback from M.Sc. Students Response by ICHARM Appropriate (11 students responded) It is inevitable, because this is a one-year master The Structure of the course curriculum is quite exhaustive and intensive (hectic). course. We need to finish the lectures within 6 (3 students) months. Some more course regarding to computer language should be introduce. (2 students) The FORTRAN language has been given little time for learning. A brief introduction on ArcGIS would have been helpful since it was my first time using it. RRI, IFAS, BTOP & GIS may be scheduled before individual study and continuous We are planning to restructure the classes of classes. (2 students) programming. We need more lecture time on the modeling. (2 students) 8 Additional time to be allocated for GIS Class The introduction to other flood modelling software like HEC HMS and Mike Flood will be beneficial for the participants along with RRI and IFAS as most of the countries have purchased those software without expertise of operating them. (2 students) Q2. Lecture (If you have any request or comment, fill out for each lecture.) Disaster Mitigation (blank) Recovery Policy (Prof. Ieda) 1. 2. **Disaster Risk Management (Prof. Ando)**

| 3. | Hydrology (Prof. Koike) | |
|----|--|---|
| 4. | Hydraulics (Prof. Huang) | |
| | Feedback from M.Sc. Students | Response by ICHARM |
| 1 | Most of the reference books referred to are not available at the PWRI and JICA libraries. | We can arrange the reference book. When we contract with JICA, we can negotiate with JICA for the purchase. |
| 5. | Basic Concepts of Integrated Flood Risk Management (IFRM) (Prof. Takeuchi) | |
| 6. | Urban Flood Management and Flood Hazard Mapping (Prof. Tanaka) | |
| | Feedback from M.Sc. Students | Response by ICHARM |
| 1 | The classes are too scattered in the timetable. It is difficult to understand which units apply to the unit when they are spread out months apart. The units need to be consolidated together so that the flow of knowledge is easier. | We have tried to arrange the lectures regularly. However, it is difficult to coordinate the subject conducted by many lecturers because the timetable of lecture depends on lecturer's schedule. |
| 7. | Flood Hydraulics and River Channel Design (Prof. Fukuoka) | · |
| | Feedback from M.Sc. Students | Response by ICHARM |
| 1 | Hopefully once his book is published it will be easier for the next students. | It is worth for us considering. |
| 8. | Mechanics of Sediment Transportation and Channel Changes (Prof. Egashira | a) |
| 9. | Control Measures for Landslide & Debris Flow (Prof. Kondo) | |
| | Feedback from M.Sc. Students | Response by ICHARM |
| 1 | The classes are too scattered in the timetable. It is difficult to understand which units apply to the unit when they are spread out months apart. The units need to be consolidated together so that the flow of knowledge is easier. | We have tried to arrange the lectures regularly. However, it is difficult to coordinate the subject conducted by many lecturers because the timetable of lecture depends on lecturer's schedule. |

| 1 | 0. River Ecohydraulics (Asso. Prof. Kibler) | |
|----|---|--|
| 1 | 1. Computer Programming (Asso. Prof. Sayama) | |
| 1 | 2. Basic Practice on Flood Forecasting & Inundation Analysis (Asso. Prof. Say | ama) |
| 1 | 3. Advanced Practice on Flood Forecasting & Inundation Analysis (Asso. Prof | . Yorozuya) |
| 1 | 4. Site Visit of Water related Disaster Management Practice in Japan (Asso. P | rof. Kibler) |
| | Feedback from M.Sc. Students | Response by ICHARM |
| | 1 Will appreciate if along the site visit the famous places of Japan are also shown. | The priority of visit to famous places of Japan is low. We go to the site to learn the Japanese engineering and countermeasures to disasters. |
| Q3 | . Daily Life in ICHARM/PWRI | |
| | Feedback from M.Sc. Students | Response by ICHARM |
| 1 | It would have been nice to find out what types of activities the researchers are working on at the institution just to broaden our perspective on research work. | At the beginning of the course, prospective supervisors gave a presentation to students. And students can access the profile on the ICHARM webpage. If students need further information, students can contact the prospective supervisors in person. |
| Q4 | . Individual Study | |
| | Feedback from M.Sc. Students | Response by ICHARM |
| 1 | They need to be more flexible so as to allow individuals make use of both the resources at JICA and at ICHARM. The 9am to 5pm timeframe does not allow us extensive use of the JICA library yet several of the reference materials could only be found there. The same applies for the thesis work. | If you consult with us, we could give some advice to you. |

Q5. Other requests to ICHARM or JICA

| Т | Feedback from M.Sc. Students | Response by ICHARM |
|---|--|---|
| | In the cafeteria, the menu is written by only Japanese. Therefore, it is difficult for us to enjoy the meal. We would like some Japanese people to help choose a menu. | We might be more considerate toward this issue. We can seek the person who take you to cafeteria voluntary. |
| 4 | The gender ratio is not so balanced. | We must agree with the feedback. However, basically, applicants' gender is not balanced. In addition, we must take into account of applicants' capacity. The balancing is difficult. |
| | If one or two Japanese students joint with us, it is useful for enjoying japan life. | ICHARM must agree with the feedback. We are sure that Japanese students will stimulate this course. |

5.1.3 This year's points for improvement

<Appropriate number of students>

The number of students this year was 13. With this number of students attending classes, exercises and field trips, lecturers and staff giving explanations were better able to pay attention to all the members, which helped refine and enrich the contents of the course. As previously mentioned, according to past questionnaires, when there were 10 to 13 students, all of them considered the number to be appropriate, and it would seem that empirically the right number of students for the design, specifics and method of instruction of the course is 10 to 12.

<Change in the number of subjects>

The contents and number of subjects are revised every year to respond to requests from students. Changes made to subjects in the past seven years are shown in Figure 5-7. The number of subjects remained at 19 from the 2nd to 4th year, after which the subjects were reduced by two in the 5th year to 17, and in the the 6th year, with a reduction of three subjects, the total was 14 subjects. In the seventh year, the total number of subjects became 15 with the addition of River Ecohydraulics.

This year, "Sustainable Reservoir Development & Management" was taken off the curriculum with the total back to 14. This subject on dam development and management was terminated because there are always some students who are from countries with no dams. We decided that it was just too much work for those students to study the subject as a requirement.



Instead, special lectures on dams were provided, considering the needs

Figure 5-7 Changes in the number of subjects of the course

of other students who are from countries with dams. These lectures were given right for all students before a study tour to dams in Japan.

As a result, the number of subjects this year was 14, which is the lowest and the same as that for the 2012-2013 period.

<Master's thesis proofreading editor>

Some of the students weren't familiar with writing papers in English. English proofreading was conducted intensively with an English proofreader hired for this purpose in the approximate three-week period from the beginning of August prior to submission of theses. GRIPS directly employed Ms. Suezawa as an English proofreader. Students were given ample opportunities to consult with the proofreader face to face, and efficient guidance tuned to the characteristics of each student's English was successfully provided.

5.2 Future Issues

In this course, some of the subjects are provided in omnibus form. Because they involve a plurality of lecturers with very different schedules, it is sometimes difficult to hold classes on a regular basis. When classes are far apart in time, it becomes difficult for students to make an association of contents between them. One possible solution for this is to explain an overall picture of a subject beforehand for students to understand how lectures by different experts fit

together. Another solution may be to compile materials prepared by different lecturers into a book form to guarantee students an easy access to the content.

For the ninth year, we have restructured the subjects related to computer programming and operation. In the past years including this year, those subjects were provided as "basic programming" or "advanced programming," for example. For the coming year, we have grouped them by type of model. This change is expected to help students learn the content more easily, for they can consistently learn a series of knowledge and skill required to operate a certain model.

Since this course is a one-year master's course, the first six months are particularly hard for students to handle all the requirements. This is something inevitable considering the nature of the course, we should continue making improvements to help students not to be overwhelmed by too much work; for example, the number of classes per day should be kept three as much as possible instead of four.

Chapter 6: Conclusion

At ICHARM, training is regarded as one of three main pillar activities, along with research and information networking.

Now that the eighth year of the course has been successfully completed, ICHARM has accumulated more know-how on training planning and administration. With students working on their master's theses, we have also contributed to solving water-related problems in the corresponding countries. These activities have given momentum to "localism," one of the keywords for ICHARM activities.

This course also makes a considerable contribution to information networking activities. That is to say, connections with the students' home organizations are becoming stronger each year, and this provides better visibility of local situations in numerous ways. This worldwide information networking through students will definitely be helpful to other ICHARM activities, and we need a system allowing us to keep close contact with the students after they have graduated.

A year may seem like a long time but is in fact quite short. However, if at least some of what the students have learned during this year-long master's course is of use in their work, then by extension it will have contributed to reducing water-related damage in their home countries. It may take several years or a few decades, but, through the implementation of this course, we expect to make a steady contribution to the mitigation of damage due to water-related disasters in our students' home countries.

- Acknowledgment -

This course has now completed its eighth year, over which we revised the overall schedule and curriculum based on past experiences and have worked to enhance both the educational content and environment for the students. There is, however, room for still more improvement, and we appreciate your opinions and suggestions.

Finally, we would also like to express our gratitude to instructors and administration officials who devoted their valuable time to providing lectures and exercises on this course, and to the MLIT offices, local government officials, and local government who warmly welcomed our field trips.

LIST OF PARTICIPANTS IN "Flood Disaster Mitigation" (J14-04015)

2014年度JICA課題別研修「洪水防災」研修員リスト

| | | | 2014年度JICA課題別研修「洪水 | September 30, 2014 ~ September 18, 2015 |
|-----|--|-------------------|--------------------------------------|--|
| No. | Photo | Country | Name (Call Name) | Organization |
| | | BANGLADESH | Mr. BHUAYAN Md Abu Baker Siddique | Sub-Divisional Engineer, Jamalpur O&M Division, Bangladesh Water Development Board |
| 1 | (00) | バングラデシュ | | |
| | | D1403067 | ブヤン エムディ アブ ベイカー シッ ディキ | |
| | | COLOMBIA | Mr. GONZALEZ ROJAS Jorge Andres | Qualified Professional, Hydrology Department, Instituto de Hidrología, Meteorología y Estudios Ambientales de Colombia (IDEAM) |
| 2 | 6.2 | コロンビア | | |
| | | D1403083 | ゴンザレス ロジャス ホルヘ アンドレ ス | |
| | | FIJI | Mr. NAWAI Josefa | Agriculture Assistant, River Engineering Section, Land & Water Resource Management Division, Ministry of |
| 3 | (7.5) | フィジー | | Agriculture |
| | Const . | D1403007 | ナワイ ジョセファ | |
| | | INDIA | Mr. SHARMA Sanjay Kumar | Scientist 'B', Centre for Flood Management Studies, National Institute of Hydrology |
| 4 | And Law | インド | | |
| | | D1403225 | シャルマ サンジェイ クマー | |
| | | INDIA | Mr. SYED Mohd Faiz | Deputy Director, River Management Co-ordination Directorate, Central Water Commission |
| 5 | (C) | インド | | |
| | De la compañía de la comp | D1403224 | サイ モド ファイズ | |
| | | KENYA | Ms. BARASA Betty Namulunda | Assistant Technical Co-ordinator Manager, Technical, Water Resources Management Authority |
| 6 | 25 | ケニア | バラサ ベティ ナムルンダ | |
| | | D1405396 | | |
| | | KENYA | Mr. ODHIAMBO Collins Otieno | Water Conservation Officer, Technical (Water Conservation), Water Resources Management Authority |
| 7 | | ケニア | オディアンボ コリンズ オティエノ | |
| | | D1405394 | Mr. OTIENO George Chilli | Water Conservation Officer, Technical (Water |
| 0 | | KENYA | | Conservation), Water Resources Management Authority |
| 8 | XXX | ケニア | オティエノ ジョージ チリ | |
| | | D1405395 | Mr. CHEEMA Sohail Babar | Meteorologist, Cabinet Secretatiat (Aviation Division), |
| 9 | - | PAKISTAN パキスタン | - | Pakistan Meteorological Department |
| 0 | S | D1404205 | チーマ ソハイル バーバー | |
| | | PAKISTAN | Mr. VIRK Muhammad Irfan | Meteorologist, Flood Forecasting Division Lahore, Pakistan Meteorological Department |
| 10 | 9 | パキスタン | - | |
| | E. | D1404204 | バーク ムハマド イルファン | |
| | | MYANMAR | Ms. Aye Aye Naing | Senior Observer, Hydrological Division, Department of Meteoroology and Hydrology National Hydrological |
| 11 | 00 | ミャンマー | - | Center, Ministry of Transport |
| | N | D1403271 | アエ アエ ナイン | |
| | | SRI LANKA | Mr. NAVARATHINAM Kirushnarupan | Irrigation Engineer, Design Branch, Head Office, Ministry of Irrigation and Water Resources Management |
| 12 | (aa) | スリランカ | | |
| | | D1403081 | ナバラシナム キルスナルパン | |
| | | SRI LANKA | Mr. VALLIPURAM Thavakkumar | Irrigation Engineer, Office of the Director of Irrigation, Vavuniya, Irrigation Department |
| 13 | (ach | スリランカ | | |
| | | D1403082 | バリプラム タバックマー | |

| | Sat. | 10/4 | | | 10/11 | | | | | 10/18 | | | | | 10/25 | | | | |
|--|------|------|--|---|-------|---|--|--------------------------------------|----------------------------|-------|---|--|---|--|-------|---|------------------------------|---|--|
| | Fri. | 10/3 | 9:00-9:30 Opening Ceremony (M.Sc) at ICHARM 9:45-11:00 Course Orientation 11:00-11:40 PWR1 tour 11:45-12:35 Welcome meeting | ())-1 Introduction: What is matured Prof. Takeuchi disaster? Risk, Hazard and (ICHARM) Vulnerability Self Study | 10/10 | P(04)-1 Lecture by Urban Site Visit Renaissance Agency | P(04)-1 Site Visit | Self Study | Self Study | 10/17 | Self Study | Self Study | Inception report | Inception report | 10/24 | (4)-6 Hydraulics Prof. Huang | (4)-7 Hydraulics Prof. Huang | Special Lecture by Mr. Sakamoto | Spesial Lecture by Prof. Yasuda |
| ton and River Changes duts Flow y time & Imministry Analysis Management Practice in Japan | Thu. | 10/2 | Entrance Ceremony at GRIPS | | 10/9 | (1)-4 ACCESS Model [Takeuchi (ICHARM) | Self Study | Self Study | Self Study | 10/16 | (2)-3 Propagation of hydrographs of water level and discharge Prof. Fukuoka in flood flows. | (2)-4 Flow resistance in rivers Prof. Fukuoka with compound channels. | Dissser management cycle: Prof. Takeuchi (1)-5 Hyogo Framework for (ICHARM) Action (ICHARM) | Self Study | 10/23 | Prof. Fukuoka | I Prof. Fukuoka | (1)-6 FRM: IFRM as part of (ICAHRM) IWRM | SelfStudy |
| Mechanics of Sediment Transportation and River Changes Control Messures for Landslide & Debris Flow R. River Ecohydraulics Disster Kisk Management Disster Risk Management Plosh Advanced Practice on Flood Forecesting & Imundation Analysis Plo3 Site Visit of Water-related Disster Management Practice in Japan | Wed. | 10/1 | | | 10/8 | PAR Model (1) Root causes, Prof. Takeuchi (1)-2 progress of dynamic pressure (ICHARM) and unsafe conditions | (1)-3 PAR Model (2) Concrete Prof Takeuchi examples (ICHARM) | Self Study | Self Study | 10/15 | | 10:40-12:50 JICA event | | Self Study | 10/22 | P(02)-1 Geographic Information Dr. Kwak System (GIS) (1) (ICAHRM) | SelfStudy | Asso. Prof. Yorozuya (ICHARM) | (1)-1 Outline of sediment- related disasters and Prof. Kondo Sabo projects |
| ke management (IFRM) kestgn tazard Mapping Inundation Analysis | Tue. | 9/30 | | | 10/7 | Self Study a | P(01)-2 Variables Sayama (ICHARM) | 4 Flood control structure Mr. Kamoto | Self Study | 10/14 | 1 Outlines of characteristics and management of Prof. Fukuoka Japanese rivers. | | Water properties and Prof. Koike -1 their roles in climate (ICHARM) system | 2 Characteristics of moist Prof. Koike air and precipitation (ICHARM) | 10/21 | Prediction method of flow resistance in compound channels and application to river channel design. | | Global energy and water Prof. Kolke cycle (ICHARM) | River basin hydrological Prof. Kolke processes (JCHARM) |
| (1) Basic Concepts of Integrated Flood Risk management (IFRM) (2) Flood Hydrauliss and River Channel Design (3) Hydrology (4) Hydrology (5) Urban Flood Management and Flood Hazard Mapping P(01) Computer Programming P(02) Basic Practice on Flood Fore-asting & Inundation Analysis | Mon. | 9/29 | | | 10/6 | Self Study | Introduction of Asso.Prof. P(01)-1 Computer Programming Sayama P(0 with Fortran90 (ICHARM) | Self Study (5)-4 | Self Study | 10/13 | () () | (2)-2 | I-(E) | (3)-2 | 10/20 | P(01)-3 Arithmetic Calculation Sayama (2)-5 (ICHARM) | Self Study | 12:30-17:00 | Medical Checkup by JICA (3)-4 |
| rer) urer) | Sun. | 9/28 | | | 10/5 | | | | | 10/12 | | | | | 10/19 | | | | |
| Lecture (Lecturer) Excercise (Lecturer) | | | 1st 9:00- period 10:30 2nd 10:45- period 12:15 | 3rd 13:15- period 14:45 4th 15:00- neriod 16:30 | | | 2nd 10:45- period 12:15 | | 4th 15:00- period 16:30 | J | | 2nd 10:45- period 12:15 | JC 3rd 13:15- period 14:45 | 4th 15:00- period 16:30 | | 1st 9:00- period 10:30 | | 3rd 13:15- period 14:45 | 4th 15:00- period 16:30 |

2014-2015 Water-related Disaster Management Course Time Table

Annex

| 11/1 | | | | | 11/8 | | | | | 11/15 | | | | | 11/22 | | | | | 11/29 | | | | |
|-------|--|---|---|--|------|--|---|---|--|-------|---|--|---|--|-------|---|---|---|---|-------|---|---|--|--|
| 10/31 | P(04)-2 Lecture of Nikko Sabo Site Visit works | P(04)-2 Lecture of Ashio Sabo Site Visit works | P(04)-2 Site Visit | P(04)-2 Site Visit | 2/11 | Japanese experiences (1) Flood (1)-9 damages and flood control Prof. Takeuchi investment | Japanese experiences (2) Poli ution and ground subsidence control | Self Study | Self Study | 11/14 | (4)-10 Hydraulics Prof. Huang | (4)-11 Hydraulics Prof. Huang | (4) -3 Hydraulics Asso. Prof. Yorozuya (ICHAMR) | (6)-1 Introduction (1) Prof. Egashira (1) (1CHARM) | 11/21 | Dynamic equilibrium of rivers Asso.Prof. (8)-1 and effective discharges for Kibler geomorphic work (ICHARM) | (8)-2 Physical aquatic habitat Asso. Prof. (8) dilotic ecosystems (ICAHRM) | Self Study | Self Study | 11/28 | (8)-5 Natural flow regimes and Asso.Prof. hydrologic alteration (ICHARM) | (8)-6 Flow restoration and Asso. Prof. (8)-6 environmental flows (ICAHRM) | P(02)-6 Rainfall-runoff- Sayama (ICHARM) | P(02)-7 Rainfall-runoff AssoProf. Sayama (ICHARM) |
| 10/30 | P(04)-2 Lecture on collaboration Site Visit | P(04) -2. Site visit at Kawaji Dam Site Visit | P(04)-2 Site visit at Yunishigawa Site Visit Dam | P(04) - 2 Site Visit | 11/6 | P(02) -4 Geographic Information Dr. Kwak System (GIS) (4) (ICAHRM) | SelfStudy | Self Study | Self Study | 11/13 | Self Study | (4)-2 Hydraulics Yorozuya (ICHARM) | (4)-8 Hydraulics Prof. Huang | (4)-9 Hydraulics Prof. Huang | 11/20 | Self Study | (4)-12 Hydraulics Prof. Huang | Self Study | P(02)-5 Rainfall-runoff: Asso.Prof. Sayama (ICHARM) | 11/27 | Self Study | (6)-4 Mechanics of sediment Prof. Egashira transportation (2) (ICHARM) | Self Study | P(04)-3 Geospatical Information Site Visit Authority of Japan (GSI) |
| 10/29 | Self Study | P(04)-2 Site Visit | P(04)-2 Tone Oozeki Barrage JAPAN WATER AGENCY Site Visit | P(04)-2 Site Visit | 11/5 | Concept of IWRM (1): (1)-7 Agenda 21, Global Water Prof. Takeuchi Partnershin | Concept of IWRM (2): (1)-8 Guideline for IWRM at Prof. Takeuchi basin scale | (1)-14 Future Issues of IFRM: Adaptation: Aging society: Mr. Watanabe Depopulation: Social Capital: | Self Study | 11/12 | Introduction of Chief ICHARM research Researchers Activity | Introduction of ICHARM research Researchers Activity | Self Study | SelfStudy | 11/19 | Discussion of Thesis | Self Study | SelfStudy | (6)-2 Introduction (2) Prof. Egashira (ICHARM) | 11/26 | Specialized use of Asso.Prof. (8)-3 hydraulic habitats by Kibler aquatic organisms (1) (ICHARM) | Specialized use of Asso. Prof. (8)-4 hydraulic habitats by Kibler aquatic organisms (II) (ICAHRM) | Self Study | (6) -3 Mechanics of sediment Prof. Egashira transportation (1) (ICHARM) |
| 10/28 | (2)-9 River cross-sections harmonizing the flood control Prof. Fukuoka and river environment | (2)-10 Flow in the dam • reservoir during floods Prof. Fukuoka P | (3)-5 Atmosphere-land Prof. Kolke P (ICHARM) (| (3)-6 Soil moisture and ground Prof. Kolke P water (ICHARM) | 11/4 | (2)-11 Flood flow and Bed • variations in the Ishikari Prof. Fukuoka (1 • River | Prov and Bet variations in the H1-1 (2)-12 there actions before and after the Prof. Fukuoka (1 the diversion | (3)-7 Runoff Prof. Koike (1 (ICHARM) | (3)-8 River basin hydrological Prof. Koike modelling (ICHARM) | 11/11 | (2)-13 Effects of the Watarase retarding basin on flood Prof. Fukuoka control by in Tone river system | (2)-14 Design Method of No.2 Consolidation Work in Prof. Fukuoka the Shinano River | P(01)-5 (f)Computer Dr. Hasegawa P(01)-5 (f)Computer (1CHARM) Programming | Self Study | 11/18 | Self Study | (1)-12 Global trends (1) Impact Prof. Oki • of climatic change | (1)-13 Global trends (2) Prof. Oki International actions | Self Study (| 11/25 | Thesis Work | Thesis Work | Thesis Work | Thesis Work |
| 10/27 | P(01)-4 Program Structure (if) Dr. Hasegawa (| P(02)-2 Geographic Information Dr. Kwak (3 System (GIS) (2) (1CAHRM) | P(02)-3 Geographic Information Dr. Kwak (ICAHRM) (ICAHRM) (ICAHRM) | Self Study (8 | 11/3 | 20 | 20 | 8 | | 11/10 | Facility tour with PWRI Joint Tour | Fasility tour with PWR1 Joint Tour | Facility tour with BRI Joint Tour P | Facility tour with BRI Joint Tour | 11/17 | P(01)-6 I/O Statement (ICHARM) | Discussion of Thesis | Self Study | Self Study | 11/24 | | | | |
| 10/26 | | | | | 11/2 | | | | | 11/9 | | | | | 11/16 | | | | | 11/23 | | | | |
| | 1st 9:00- period 10:30 | 2nd 10:45- period 12:15 | 3rd 13:15- period 14:45 | 4th 15:00- period 16:30 | | 1st 9:00- period 10:30 | 1 | 3rd 13:15- period 14:45 | 4th 15:00- period 16:30 | | | 2nd period | 3rd 13:15- period 14:45 | 4th period | ӚΛ | | : | 3rd 13:15- period 14:45 | | | | 2nd 10:45- period 12:15 | 3rd 13:15- period 14:45 | 4th 15:00- period 16:30 |

| 12/6 | | | | | 12/13 | | | | | 12/20 | | | | | 12/27 | | | | | 1/10 | | | | |
|-------|--|--|--|--|-------|--|---|---|--|-------|---|--|---|--|-------|--|---|----------------------------|----------------------------|------|-------------|-------------|-------------------------------------|---|
| 12/5 | Hydrogeomorphic interaction: Asso.Prof. (8)-9 river response to flow and Kibler sediment alteration (ICHARM) | Environmental Impacts (8)-10 of Dams Guest Lecturer, Mr. Iwami, ICHARM | P(01)-9 Quiz(1) Dr. Hasegawa (ICHARM) | Self Study | 12/12 | P(02)- Large-scale Runoff Dr. Gusyev 12 analysis with BTOP (1) (ICHARM) | (4)-15 ** Examination** Prof. Huang | Self Study | (6)-8 Mechanics of sediment Prof. Egashira transportation (6) (ICHARM) | 12/19 | P(04)-4 Lecture at JMA Tokyo | P(04)-4 Tokyo | P(04)-4 Tokyo | P(04)-4 Tokyo | 12/26 | | (6)-9 Mechanics of debris flow Prof. Egashira (ICHARM) | Self Study | Self Study | 1/9 | Self Study | Self Study | () ** Examination ** Prof. Takeuchi | |
| 12/4 | Japanese experiences (3) Comprehensive flood management (1)-11 Comprehensive flood management neasures and policy evolution from Prof. Takeuchi river to badan | (1)-15 Lecture Prof. Takeuchi | P(02)-9 Runoff analysis with Dr. Shreatha (ICHARM) | Self Study | 12/11 | P(01)-11 Arrays (ICHARM) | P(02)- Runoff analysis with Dr. Shreatha 10 IFAS (2) (ICHARM) | P(02)-II Runoff analysis with Dr. Shrestha (ICHARM) | (6)-7 Mechanics of sediment Prof. Egashira transportation (5) (ICHARM) | 12/18 | (5)-5 comprehensive flood comprehensive flood control measures -Tsurumi river- | P(04)-4 Site visit at the Tokyo Tokyo | P(04)-4 Kawawa River Retarding Tokyo Basin | P(04)-4 Kirigaoka Regulating Tokyo Pond | 12/25 | Thesis Work | Thesis Work | Thesis Work | Thesis Work | 1/8 | | | rroject cycle management | |
| 12/3 | (8)-7 Aquatic-terrestrial Asso.Prof. (8)-7 ecosystem linkages** (ICHARM) | (8)-8 Ecosystem disturbance Kibler (ICAHRM) | P(02)-8 Rainfall-runoff- Sayama inundation modeling (4) (ICHARM) | (6) -5 Mechanics of sediment Prof. Egashira transportation (3) (ICHARM) | 12/10 | P(01)- Hydrologic Application Asso.Prof. 10 Exercise (1) (JCHARM) | (8)-12 Environmental Impacts Of Dams, Professor Sumi, Prof. Sumi Kyoto University | (8)-13 Sediment management in reservoirs, Professor Prof. Sumi Sumi, Kyoto University | (8)-14 Sediment management in (8)-14 reservoirs, Professor Prof. Sumi Sumi, Kyoto University | 12/17 | P(04)-4 Site Visit | P(04)-4 Tokyo | P(04)-4 Lecture at Kanto Regional Bureau of MLIT ^{Tokyo} | P(04)-4 Tokyo | 12/24 | Thesis Work | Thesis Work | Thesis Work | Thesis Work | 1/7 | | | гтојест сусае мападешени | |
| 12/2 | (3)-10 Ground-based remote Prof. Koike sensing - radar (ICHARM) | P(01)-8 Program Structure (do Dr. Hasegawa (ICHARM) | (3)-11 Space-based remote Prof. Kolke sensing – satellite (ICHARM) | (3)-12 Frequency and time Prof. Kolke ((CHARM) | 12/9 | Self Study | (4)-4 Exercise Asso. Prof. (| (4)-5 Exercise Asso. Prof. (| SelfStudy | 12/16 | (3)-15 Lecture Prof. Kolke (ICHARM) | P(02)- Large-scale Runoff Dr. Gusyev 13 analysis with BTOP (2) (ICHARM) | P(02)- Large-scale Runoff Dr. Gusyev 14 analysis with BTOP (3) (ICHARM) | SelfStudy | 12/23 | | | | | 1/6 | | | rroject cycle management | |
| 12/1 | Self Study 0 | P(01)-7 Program Structure (do Dr. Hasegawa P (ICHARM) | (4)-13 Pre-meething for the Asso. Prof. (1) exercise Yorozuya | Electromagnetic theory Prof. Kolke (3)-9 as a basis of remote (ICHARM) (CHARM) sensing | 12/8 | (3)-13 Cost-benefit analysis and Prof. Koike (ICHARM) | | (8)-11 Ecosystem services and Kibler tiver restoration (ICHARM) (| (6)-6 Mechanics of sediment Prof. Egashira transportation (4) (ICHARM) | 12/15 | (8)-15 **Examination** Kibler ((CHARM) (ICHARM) | P(01)-12 Arrays Dr. Ushiyama P (ICHARM) L | Procedures and P(01)-13 Structured Programming (ICHARM) 1 (subroutine, function) | | 12/22 | P(01)-14 Quiz(2) Dr. Ushiyama (ICHARM) | P(01)-15 Hydrologic Application AssoProf. Sayama (ICHARM) | (1) Lecture Prof. Takeuchi | Self Study | 1/5 | Thesis Work | Thesis Work | Thesis Work | (8) ** Examination ** Prof Koike (ICHARM) |
| 11/30 | | | | | 12/7 | | | | | 12/14 | | | | | 12/21 | | | | | 1/4 | | | | |
| | 1st 9:00- period 10:30 | 2nd 10:45- period 12:15 | | 4th 15:00- period 16:30 | | 1st 9:00- period 10:30 | 2nd 10:45- | | 4th 15:00- period 16:30 | ເອວ | | 2nd period | 3rd 13:15- period 14:45 | 4th 15:00- period 16:30 | | 1st 9:00- period 10:30 | _ | 3rd 13:15- period 14:45 | 4th 15:00- period 16:30 | | | _ | 3rd 13:15- period 14:45 | 4th 15:00- period 16:30 |

| 1/17 | | | | | 1/24 | | | | | 1/31 | | | | | 2/7 | | | | | 2/14 | | | | |
|------|--|--|--|--|------|---|---|--|----------------------------|------|---|--|--|--|-----|-------------------------------------|-------------------------------------|-------------------------------------|------------------------------------|------|--|---|---|---|
| 1/16 | (7)-2 Sediment yield, transport and deposition in a river Prof. Sasahara basin | (7)-3 Sabo planning and control of sediment Prof. Sasahara transport | (7)-4 Planning and design of Prof. Sasahara Sabo facilities | Self Study | 1/23 | National Research Institute P(04)-3 off-Earth Science and Site Visit Disaster Prevention (NIED) | Self Study | 1st Interim Presentation | | 1/30 | (9)-14 Disaster Mitigation - Recovery Policy | (9)-15 Disaster Mitigation - Recovery Policy | | | 2/6 | (10)-14 Disaster Risk Management | (10)-15 Disaster Risk Management | | | 2/13 | (7)-11 Hazard mapping for sediment-related Dr. Takanashi disasters | (7)-12 Training of hazard mapping for sediment- Dr. Takanashi related disasters (1) | (7)-13 Training of hazard mapping for sediment- Dr. Takanashi related disasters (2) | |
| 1/15 | (6)-11 Mechanics of debris flow Prof. Egashira (7) (1CHARM) | (6)-12 Bed forms and flow Prof. Egashira resistance (1) (ICHARM) | Self Study | Self Study | 1/22 | (6)-15 sediment transport Prof. Egashira P(process in drainage (ICHARM) | P(03)-1 ArcGIS Data Dr. Kwak (ICHARM) | P(03)-2 ArcGIS Data Dr. Kwak (ICHARM) | Thesis Work | 1/29 | (9)-12 Disaster Mitigation - (9) | (9)-13 Disaster Mitigation - (9) | | | 2/5 | (10)-12 Disaster Risk (1) | (10)-13 Disaster Risk (1) | | | 2/12 | P(03)-3 ArcGIS Data Dr. Kwak (7 management (1CHARM) | P(03)-4 ArcGIS Data Dr. Kwak (7 management (JCHARM) | (7)-10 Warning and evacuation system for sediment- Dr. Hara related disasters | Self Study |
| 1/14 | Self Study | (6)-10 Bed forms and flow Prof. Egashira resistance (2) (ICHARM) | (2) 15 ** Examination ** Prof. Fukuoka | (2)-15 ** Examination ** Prof. Fukuoka | 1/21 | Self Study | (6)-13 Prediction of channel Prof. Egashira (ICHARM) (ICHARM) | (6)-14 Prediction of channel Prof. Egashira (ICHARM) (ICHARM) | Self Study | 1/28 | (9) -9 Disaster Mitigation - Recovery Policy | (9)-10 Disaster Mitigation - Recovery Policy | (9) -11 Disaster Mitigation - Recovery Policy | | 2/4 | (10)-9 Disaster Risk Management | (10)-10 Disaster Risk Management | (10)-11 Disaster Risk Management | | 2/11 | | | | |
| 1/13 | (5)-2 Flood control planning Prof. Tanaka | (5)-10 Flood frequency Prof. Tanaka (analysis(3) | Self Study | Self Study | 1/20 | Self Study | (7)-5 Restoration of vegetation Dr. Osanal (| Countermeasures for (7)-6 earthquake-induced natural Dr. Osanai Dams | Self Study | 1/27 | (9)-5 Disaster Mitigation - Recovery Policy | (9)-6 Disaster Mitigation - Recovery Policy (| (9)-7 Disaster Mitigation - Recovery Policy (| (9)-8 Disaster Mitigation - Recovery Policy | 2/3 | (10)-5 Disaster Risk Management | (10)-6 Disaster Risk Management | (10)-7 Disaster Risk Management | (10)-8 Disaster Risk Management | 2/10 | Self Study | (7)-7 Introduction of Dr. Tsunaki and slides | (7)-8 Survey and emergency Dr. Tsunaki response for landslides | Special Lecture by the Chief Exective |
| 1/12 | | | | | 1/19 | (5)-1 Laws for flood risk Prof. Tanaka management in Japan | (5)-8 Flood frequency Prof. Tanaka analysis(1) | (5)-9 Flood frequency Prof. Tanaka analysis(2) | Self Study | 1/26 | (9)-1 Disaster Mitigation - Recovery Policy | (9)-2 Disaster Mitigation - Recovery Policy | (9)-3 Disaster Mitigation - Recovery Policy | (9)-4 Disaster Mitigation - Recovery Policy | 2/2 | (10)-1 Disaster Risk Management | (10)-2 Disaster Risk Management | (10)-3 Disaster Risk Management | (10)-4 Disaster Risk Management | 2/9 | Thesis Work | Thesis Work | Thesis Work | Thesis Work |
| 1/11 | | | | | 1/18 | | | | | 1/25 | | | | | 2/1 | | | | | 2/8 | | | | |
| | 1st 9:00- period 10:30 | 2nd 10:45- period 12:15 | | 4th 15:00- period 16:30 | nui | Js period 10:30 | 2nd 10:45- period 12:15 | | 4th 15:00- period 16:30 | | | 2nd 10:40- period 12:10 | 3rd 13:20- period 14:50 | 4th 15:00- period 16:30 | | 1st 9:00- period 10:30 | 2nd 10:40- period 12:10 | | 4th 15:00- period 16:30 | | | 2nd period | 3rd 13:15- period 14:45 | |

| 2/21 | | | | | 2/28 | | | | | 3/7 | | | | | 3/14 | | SENDAI COMMITTEE FOR THE UN WORLD | CONFERENCE ON DISASTER RISK | KEDUCTION | 3/21 | | | | | 3/28 | | | | |
|------|---|--|--|--|------|--|---|--|---|-----|---------------------------------------|---|----------------------------|-------------|------|-------------|---|--------------------------------|-----------------------------|------|-----------------------------|---------------|---------------------------------------|----------------------------------|------|-------------|-------------|--|-------------------------------------|
| 2/20 | Mechanics of Sediment Transportation and River (ICHARM) Changes | Self Study | Self Study | Self Study | 2/27 | 3 Local disaster management plan Prof. Tanaka | (5)-6 Flood hazard map Prof. Tanaka | 7 Evacuation Plan with Prof. Tanaka Flood Forecast | Self Study | 3/6 | Thesis Work | Thesis Work | Thesis Work | Thesis Work | 3/13 | Thesis Work | Thesis Work | Thesis Work | Thesis Work | 3/20 | Thesis Work | Thesis Work | Thesis Work | Thesis Work | 3/27 | Self Study | Self Study | 2nd Interim Presentation | |
| 2/19 | P[03]- BTOP Dr. Gusyev (6) 12 (ICHARM) (6) | P(03) - BTOP Dr. Gusyew 13 (ICHARM) | Self Study | Self Study | 2/26 | Thesis Work | Thesis Work | Thesis Work | Thesis Work | 3/5 | Thesis Work | Thesis Work | Thesis Work | Thesis Work | 3/12 | Thesis Work | Thesis Work | Thesis Work | Thesis Work | 3/19 | Thesis Work | Thesis Work | Thesis Work | Thesis Work | 3/26 | Thesis Work | Thesis Work | Thesis Work | Thesis Work |
| 2/18 | P(03)-11 BTOP Dr. GUSVEV (ICHARM) | Self Study | Self Study | Self Study | 2/25 | Thesis Work | Thesis Work | Thesis Work | Thesis Work | 3/4 | Thesis Work | Thesis Work | Thesis Work | Thesis Work | 3/11 | Thesis Work | Thesis Work | Thesis Work | Thesis Work | 3/18 | Thesis Work | Thesis Work | Thesis Work | Thesis Work | 3/25 | Thesis Work | Thesis Work | Thesis Work | Thesis Work |
| 2/17 | P(03)-5 Satellite in age Dr. Kwak (ICHARM) | P(03)-6 Image analysis with Dr. Kwak tutorial data with AreGIS (ICHARM) | Self Study | Special Lecture by the Chief Exective | 2/24 | P(03)-7 Application of image Dr. Kwak analysis with ArcGIS (JCHARM) | Self Study | Self Study | Self Study | 3/3 | P(03)-9 IFAS Dr. Shrestha (ICHARM) | P(03)- IFAS Dr. Shrestha 10 (ICHARM) | Self Study | SelfStudy | 3/10 | Thesis Work | Thesis Work | Thesis Work | Thesis Work | 3/17 | Self Study | Self Study | P(03)- RRI Asso. Prof. 14 (ICHARM) | P(03)- RRI Sayama 15 (JCHARM) | 3/24 | Self Study | Self Study | (7)-14 Application of Prof. Kondo & abov/andslide projects Dr. Osanai to other countries (1) | (7)-15 Application of Prof. Kondo & |
| 2/16 | Self Study | Self Study | (7)-9 Permanent measures for andslide damage Dr. Tsunaki reduction | Thesis Work | 2/23 | | (5)-12 Geomorphology around rivers and alluvial plain Prof. Sugai (1) | (5)-13 Geomorphology around rivers and alluvial plain Prof. Sugai (2) | (5)-14 Developments in social sciences on people's reactions Prof. Hayashi and responses to disasters | 3/2 | P(03)-8 IFAS Dr. Shrestha (ICAHRM) | Thesis Work | Thesis Work | Thesis Work | 3/9 | Thesis Work | Thesis Work | Thesis Work | Thesis Work | 3/16 | | | | | 3/23 | Thesis Work | Thesis Work | Thesis Work | Thesis Work |
| 2/15 | | | | | 2/22 | | | | | 3/1 | | | | | 3/8 | | | | | 3/15 | | SITE VISIT IN | ISHINOMAKI | | 3/22 | | | | |
| 10 | $\mathbf{Fe}_{\mathbf{1st}}^{\mathbf{1st}} = 9:00-$ | 2nd period | | | | 1st 9:00- period 10:30 | 2nd 10:45- period 12:15 | 2 | : | | | 2nd 10:45- period 12:15 | 3rd 13:15- period 14:45 | | | | 2nd 10:45- period 12:15 | 3rd period | fc] Period 16:30 | | L 1st 9:00- period 10:30 | | 3rd 13:15- period 14:45 | 1 | | | - | 3rd 13:15- period 14:45 | |

| W_{W} < | | 3/29 | 3/30 | 3/31 | 4/1 | 4/2 | 4/3 | 4/4 |
|--|---|------|------------------------------------|-------------|--|-------------|-------------|--------------------------------------|
| (1, 0) $(1, 0)$ | | | Thesis Work | Thesis Work | Thesis Work | Thesis Work | Thesis Work | |
| 1000000000000000000000000000000000000 | | 4/5 | 4/6 | 4/7 | 4/8 | 4/9 | 4/10 | 4/11 |
| (10) | | | 12:00-13:00 Cherry bloosom viewing | Thesis Work | Thesis Work | Thesis Work | | |
| Total LaborationTotalTotal Labo | 1 | 4/12 | 4/13 | 4/14 | 4/15 | 4/16 | 4/17 | 4/18 |
| (10) (20) (20) (20) (20) (20) (20) (20) (20) (10) < | | | Examination | Thesis Work | Self study Lecture for an Exercise in Mizzes Stra Victor | Thesis Work | Openday | |
| NormThe formThe form </th <th>1</th> <th>4/19</th> <th>4/20</th> <th>4/21</th> <th>111gata 316 V 51</th> <th>4/23</th> <th>4/24</th> <th>4/25</th> | 1 | 4/19 | 4/20 | 4/21 | 111gata 316 V 51 | 4/23 | 4/24 | 4/25 |
| (66 (27) (27) (26) < | | | Thesis Work | Thesis Work | Thesis Work | | | P(04) Site Visit |
| 1ThereforeThe | | 4/26 | 4/27 | 4/28 | 4/29 | 4/30 | 5/1 | 5/2 |
| 30 64 64 64 66 67 66 67 67 68 66 67 68 66 | | Ţ | Thesis Work | Thesis Work | | Thesis Work | Thesis Work | |
| NoSubset with the set of the | 1 | 5/3 | 5/4 | 5/5 | 5/6 | 5/7 | 5/8 | 5/9 |
| y00y10y | | | | | | Thesis Work | Thesis Work | |
| Image: function of the state of the stat | | 5/10 | 5/11 | 5/12 | 5/13 | 5/14 | 5/15 | 5/16 |
| 3/10 $5/10$ $5/10$ $5/10$ $5/2$ | | | Thesis Work | Thesis Work | Self Study 3rd Interim Presentation (Tentative) | Thesis Work | Thesis Work | |
| (i) The form | | 5/17 | 5/18 | 5/19 | 5/20 | 5/21 | 5/22 | 5/23 |
| 224 526 526 526 526 526 526 520 <th< th=""><th></th><th></th><th>Thesis Work</th><th>Thesis Work</th><th>Thesis Work</th><th>Thesis Work</th><th>Thesis Work</th><th></th></th<> | | | Thesis Work | Thesis Work | Thesis Work | Thesis Work | Thesis Work | |
| Heis bitTheis bothTheis bothTheis bothRoleRo | | 5/24 | 5/25 | 5/26 | 5/27 | 5/28 | 5/29 | 5/30 |
| 531 $6/1$ $6/2$ $6/2$ $6/3$ $6/4$ $6/5$ $6/5$ $6/1$ These WorkThese Work | | | Thesis Work | Thesis Work | | | | P(04) Site Visit P(04) Site Visit |
| 0.7These WorkThese WorkT | 1 | 5/31 | 6/1 | 6/2 | 6/3 | 6/4 | 6/5 | 9/9 |
| 67 $6/8$ $6/9$ $6/9$ $6/1$ $6/1$ $6/2$ | | | Thesis Work | Thesis Work | Thesis Work | Thesis Work | Thesis Work | |
| These WorkThese WorkThese WorkThese Work $\mathbf{p}(\mathbf{a})$ HACDIMA RETADDIG BAIN $\mathbf{a}(\mathbf{J})$ | 1 | 6/7 | 6/8 | 6/9 | 6/10 | 6/11 | 6/12 | 6/13 |
| 6/14 6/15 6/16 6/17 6/18 6/19 6/10 <th< td=""><th></th><td>,</td><td>Thesis Work</td><td>Thesis Work</td><td>Thesis Work</td><td>Thesis Work</td><td></td><td></td></th<> | | , | Thesis Work | Thesis Work | Thesis Work | Thesis Work | | |
| Thesis Work Thesis Work Thesis Work Thesis Work Thesis Work 6/21 6/22 6/23 6/24 6/25 6/26 1 Thesis Work Thesis Work Thesis Work Thesis Work 1 | | 6/14 | 6/15 | 6/16 | 6/17 | 6/18 | 6/19 | 6/20 |
| 6/21 6/22 6/23 6/24 6/25 6/26 1 Thesis Work < | | | Thesis Work | Thesis Work | Thesis Work | Thesis Work | Thesis Work | |
| Thesis Work Thesis Work Thesis Work Thesis Work | | | 6/22 | 6/23 | 6/24 | 6/25 | 6/26 | 6/27 |
| | | | Thesis Work | Thesis Work | Thesis Work | Thesis Work | Thesis Work | |

| 7/4 | | 11/1 | | 7/18 | | 7/25 | | 8/1 | | 8/8 | | 8/15 | | 8/22 | | 8/29 | | 9/5 | | 9/12 | | 9/19 | |
|------|---|------|---|------|---|------|---|------|-------------|-----|-------------|------|--------------------------------|------|--------------------------------------|------|-------------------|------|-------------------|-----------|-----------------------------|------|------------------------------|
| 7/3 | Deadline of submission of the Ist draft thesis | 7/10 | Thesis Work | 21/2 | Thesis Work | 7/24 | Deadline of submission of the 2nd draft thesis | 7/31 | Thesis Work | 8/7 | Thesis Work | 8/14 | Thesis Work | 8/21 | Submission of Master Thesis to GRIPS | 8/28 | Makig Action Plan | 9/4 | Makig Action Plan | 9/11 | Presentation on action plan | 9/18 | Return to home Country |
| 7/2 | Thesis Work | 7/9 | Thesis Work | 7/16 | Thesis Work | 7/23 | Thesis Work | 7/30 | Thesis Work | 8/6 | Thesis Work | 8/13 | Thesis Work | 8/20 | Thesis Work | 8/27 | Makig Action Plan | 9/3 | Makig Action Plan | 01/6 | Makig Action Plan | 9/17 | Graduation Celemony at GRIPS |
| 1/1 | Thesis Work | 7/8 | 4th Interim Presentation (Tentative) | 7/15 | Thesis Work | 7/22 | Thesis Work | 7/29 | Thesis Work | 8/5 | Thesis Work | 8/12 | Final Presentation (Tentative) | 8/19 | Thesis Work | 8/26 | Makig Action Plan | 9/2 | Makig Action Plan | 6/6 | Makig Action Plan | 9/16 | Closing Celemony at JICA |
| 6/30 | Thesis Work | 1/1 | Thesis Work | 7/14 | Thesis Work | 7/21 | Thesis Work | 7/28 | Thesis Work | 8/4 | Thesis Work | 8/11 | Thesis Work | 8/18 | Thesis Work | 8/25 | Makig Action Plan | 1/6 | Makig Action Plan | 9/8 | Makig Action Plan | 9/15 | |
| 6/29 | Thesis Work | 7/6 | Thesis Work | 7/13 | P(02)- Remote Sensing for Nonzwas 15 Imundation Mapping (RS) Nonzwas (4)-14 Review of the exercise Asso. Prof. | 7/20 | | 7/27 | Thesis Work | 8/3 | Thesis Work | 8/10 | Thesis Work | 8/17 | Thesis Work | 8/24 | Makig Action Plan | 8/31 | Makig Action Plan | 2/6 | Makig Action Plan | 9/14 | |
| 6/28 | | 7/5 | Flood Fighting Drill in Tsuku ba (3)-11 Emergency operation | 7/12 | | 7/19 | | 7/26 | | 8/2 | | 8/9 | | 8/16 | | 8/23 | | 8/30 | | 9/6 | | 9/13 | |
| | AM PM | | AM Ts Ts PM (5 | | Įnľ | | AM PM | | AM PM | | AM PM | 1 | [₩] ₩ Sn | 3r | MA Ma | | AM PM | | AM PM | | ^{ĕ ĕ} | | AM PM |

Annex

| Lecture | Disaster Management Policies A and Infrastructure As | | Disaster Management Policies and Building Aspe | | Hydrology | |
|------------|---|--------------------|--|-------------|---|--|
| Number | DMP2000E Prof. Hitoshi Ieda Winter | | DMP2010E | | DMP2800E | |
| Instructor | | | Prof. Shoichi And | lo | Prof. Toshio KOIKE | |
| Period | | | Winter | | Fall through Wint | ær |
| 1 01101 | Lecture | Lecturer | Lecture | Lecturer | Lecture | Lecturer |
| 1 | Anti-Disaster Human Actions | Prof. IEDA | Recent large-scale disasters 2001 - 2010 | Prof. Ando | Water properties and their roles in climate system | Prof. Koike, ICHARM/ Tokyu Univ. |
| 2 | Anti-Disaster Design Philosophies in Infrastructure Facilities | Prof. IEDA | Lessons from 1995 Kobe/2011 Tohoku | Prof. Ando | Characteristics of moist air and precipitation | Prof. Koike, ICHARM/ Tokyu Univ. |
| 3 | Anti-Disaster Planning Philosophies in Wide-Area Systems | Prof. IEDA | Basics of Disaster Risk Management | Prof. Ando | Global energy and water cycle | Prof. Koike, ICHARM/ Tokyu Univ. |
| 4 | Wind and Rain Disaster Management in Railway Operation | Prof. SHIMAMURA | Disaster Risk Management in Japan | Prof. Ando | River basin hydrological processes | Prof. Koike, ICHARM/ Tokyu Univ. |
| 5 | Heavy Rain, Snow and Other Disasters in Road Systems (Mr. Takaaki KUSAKABE) | Mr. KUSAKABE | Urban policy and disaster management | Prof. Ando | Atmosphere-land interaction | Prof. Koike, ICHARM/ Tokyu Univ. |
| 6 | Heavy Rain, Snow and Other Disasters in Road Systems (Mr. Takaaki KUSAKABE) | Mr. KUSAKABE | Building / housing policy and technology | Prof. Ando | Soil moisture and ground water | Prof. Koike, ICHARM/ Tokyu Univ. |
| 7 | Storm Surge, Tsunami and Other Disasters in Port, Coast and Airport | Mr. SUZUKI | Community based DM / risk communication | Prof. Ando | Runoff | Prof. Koike, ICHARM/ Tokyu Univ. |
| 8 | Storm Surge, Tsunami and Other Disasters in Port, Coast and Airport | Mr. SUZUKI | (presentation and discussion 1with A: Prof. Ieda) | Prof. Ando | River basin hydrological modelling | Prof. Koike, ICHARM/ Tokyu Univ. |
| 9 | Disasters and Restoration in Rural Area | Prof. SANO | (presentation and discussion 2 with A: Prof. Ieda) | Prof. Ando | Electromagnetic theory as a basis of remote sensing | Prof. Koike, ICHARM/ Tokyu Univ. |
| 10 | Site Based Study in Tokyo Metropolitan District | Prof. IEDA | (presentation and discussion 3 with A: Prof. Ieda) | Prof. Ando | Ground-based remote sensing - radar | Prof. Koike, ICHARM/ Tokyu Univ. |
| 11 | Site-Based Study in Tokyo Metropolitan District | Prof. IEDA | Practice of Disaster Risk Management (field visit I) | Prof. Ando | Space-based remote sensing – satellite | Prof. Koike, ICHARM/ Tokyu Univ. |
| 12 | History of Water-Disasters and Flood Management in Japan | Prof. FUKUOKA | Practice of Disaster Risk Management (field visit II) | Prof. Ando | Frequency and time series analysis | Prof. Koike, ICHARM/ Tokyu Univ. |
| 13 | (2) Role of Science and Engineering for Disaster Management | Prof. HORI | Practical Technologies for Urban and Building Safety | Prof. Ando | Cost-benefit analysis and optimization | Prof. Koike, ICHARM/ Tokyu Univ. |
| 14 | Group Presentation and Discussion: Philosophies and Lessons from the Past | Prof. IEDA | Community Based Disaster Management (case studies) | Prof. Ando | Climate change impact assessment and adaptation | Prof. Koike, ICHARM/ Tokyu Univ. |
| 15 | Group Presentation and Discussion: Philosophies and Lessons from the Past | Prof. IEDA | Special lecture "Disaster Risk Management in Japan" | Prof. Ikeya | Examination | |

| Lecture | ecture Hydraulics n | | Basic Concepts of Integrated Flood Risk management (IFRM) | | Urban Flood Management and Flood Hazard Mapping | | |
|------------|---|-----------------------------------|---|---------------------------------------|---|-----------------------------|--|
| Number | | | DMP2820E | · · · · · · · · · · · · · · · · · · · | | DMP2870E | |
| Instructor | Prof. Guangwei HU | ANG Prof. Kuniyoshi TAKEUCHI | | UCHI | Prof. Shigenobu TANAKA | | |
| Period | Fall through Win | | Fall through Winter | | Fall through Spring | | |
| 101100 | Lecture | Lecturer | Lecture | Lecturer | Lecture | Lecturer | |
| 1 | | Asso. Prof. Yorozuya ICHARM | Introduction: What is natural disaster? Risk, Hazard and Vulnerability | · · · · · · · · · · · · · · · · · · · | Laws for flood risk management in Japan | Prof. Tanaka, Kyoto Univ | |
| 2 | Flow resistance in open channel, Flow resistance calculation in engineering practice | Asso. Prof. Yorozuya ICHARM | | Prof. Takeuchi, ICHARM | Flood control planning (1) | Prof. Tanaka, Kyoto Univ | |
| 3 | Basics of water surface profiles of open channel flow, Basics of flood wave | Asso. Prof. Yorozuya ICHARM | | Prof. Takeuchi, ICHARM | Flood control planning(2) | Prof. Tanaka, Kyoto Univ | |
| 4 | Experimental study of flow resistance and water surface profiles (1) | | | Prof. Takeuchi, ICHARM | Local disaster management plan | Mr. Kamoto, ICHARM | |
| 5 | Experimental study of flow resistance and water surface profiles (2) | | | Prof. Takeuchi, ICHARM | Case study of comprehensive flood control measures - Tsurumi river- | Mr. Imbe, ARSIT | |
| 6 | Systematic classification of water surface profiles | Prof. Huang, Sophia Univ. | IFRM and traditional FRM; IFRM as part of IWRM | Prof. Takeuchi, ICHARM | Flood hazard map | Prof. Tanaka, Kyoto Univ | |
| 7 | Hydraulic jump and its application | Prof. Huang, Sophia Univ. | | Prof. Takeuchi, ICHARM | Evacuation Plan with Flood Forecast | Prof. Tanaka, Kyoto Univ | |
| 8 | | Prof. Huang, Sophia Univ. | Concept of IWRM (2): Guideline for IWRM at basin scale | Prof. Takeuchi, ICHARM | Flood frequency analysis (1) | Prof. Tanaka, Kyoto Univ | |
| 9 | Unsteady flow models | Prof. Huang, Sophia Univ. | Japanese experiences (1) Flood damages and flood control investment | Prof. Takeuchi, ICHARM | Flood frequency analysis (2) | Prof. Tanaka, Kyoto Univ | |
| 10 | | Prof. Huang, Sophia Univ. | | Prof. Takeuchi, ICHARM | Flood frequency analysis (3) | Prof. Tanaka, Kyoto Univ | |
| 11 | Numerical methods for unsteady flow simulation (2) | Prof. Huang, Sophia Univ. | | Prof. Takeuchi, ICHARM | Emergency operation | | |
| 12 | Channel design | Prof. Huang, Sophia Univ. | | Prof. Oki, Tokyo Univ. | Geomorphology around rivers and alluvial plain (1) | Prof. Sugai, Kyoto Univ | |
| 13 | On site flow measurement (1) | Asso. Prof. Yorozuya ICHARM | | Prof. Oki, Tokyo Univ. | Geomorphology around rivers and alluvial plain (2) | Prof. Sugai, Kyoto Univ | |
| 14 | On site flow measurement (2) | Asso. Prof. Yorozuya ICHARM | Application of Sabo Works and landslide countermeasures to overseas countries | | Developments in social sciences on people 's reactions and responses to disasters | | |
| 15 | Examination | | Examination | | Examination | | |

| Lecture | Flood Hydraulics and River C | hannel Design | Mechanics of Sediment Transportation and River Changes DMP3820E Prof. Shinji EGASHIRA | | |
|------------|---|-----------------------------|---|---------------------------|--|
| Number | DMP3810E | | | | |
| Instructor | Prof. Shoji FUKUC | KA | | | |
| Period | Fall through Wint | | Fall through Win | | |
| I CIIOU | Lecture | Lecturer | Lecture | Lecturer | |
| 1 | Outlines of characteristics and management of Japanese rivers | Prof. Fukuoka, Chuo Univ | Introduction (1) - Characteristics of sediment | Prof. Egashira, ICHARM | |
| 2 | Occurrence of flood flows | Prof. Fukuoka, Chuo Univ | Introduction (2) - Sediment transportation and corresponding channel changes - Methods to evaluate channel changes | | |
| 3 | Propagation of hydrographs of water level and discharge in flood flows | Prof. Fukuoka, Chuo Univ | Mechanics of sediment transportation (1) - Parameters associated with sediment transportation | Prof. Egashira, ICHARM | |
| 4 | Flow resistance in rivers with compound channels | Prof. Fukuoka, Chuo Univ | Mechanics of sediment transportation (2) - Critical condition for initiating bed load | Prof. Egashira, ICHARM | |
| 5 | Prediction method of flow resistance in compound channels and application to river course design | Prof. Fukuoka, Chuo Univ | Mechanics of sediment transportation (3) - Bed load formulas | Prof. Egashira, ICHARM | |
| 6 | Quasi-two dimensional analysis of flood flows in rivers with vegetations | Prof. Fukuoka, Chuo Univ | Mechanics of sediment transportation (4) • Bed load formulas | Prof. Egashira, ICHARM | |
| 7 | Effects of Channel Vegetations on Flood Propagation | Prof. Fukuoka, Chuo Univ | Mechanics of sediment transportation (5) - Extension of bed load formula to non-uniform sediment | Prof. Egashira, ICHARM | |
| 8 | Relationship between dimensionless width, depth and discharge in rivers - Learning from natural rivers | Prof. Fukuoka, Chuo Univ | Mechanics of sediment transportation (6) - Suspended load | Prof. Egashira, ICHARM | |
| 9 | River cross-sections harmonizing flood control and river environment | Prof. Fukuoka, Chuo Univ | Mechanics of debris flow (1) - Constitutive equations - Debris flow characteristics over erodible beds | Prof. Egashira, ICHARM | |
| 10 | Flow in the dam reservoir during floods | Prof. Fukuoka, Chuo Univ | Mechanics of debris flow (2) - A bed load formula derived from constitutive equations | Prof. Egashira, ICHARM | |
| 11 | Flood flow and Bed variations in the Ishikari River | Prof. Fukuoka, Chuo Univ | Bed forms and flow resistance (1) - Geometric characteristics of bed forms - Formative domain of bed forms | Prof. Egashira, ICHARM | |
| 12 | Flow and Bed variations in the Hirriver sections before and after the flow diversion | Prof. Fukuoka, Chuo Univ | Bed forms and flow resistance (2) • Flow resistance | Prof. Egashira, ICHARM | |
| 13 | Effects of the Watarase retarding basin on flood control by in Tone river system | Prof. Fukuoka, Chuo Univ | Prediction of channel changes (1) - Governing equations employed in steep areas - Topographic change in steep areas | ICHARM | |
| 14 | Design Method of No.2 Consolidation Work in the Shinano River | Prof. Fukuoka, Chuo Univ | Prediction of channel changes (2) · Governing equations employed in alluvial reaches · Topographic change in alluvial reaches | | |
| 15 | Summary of "Flood Hydraulics and River Channel Design" | Prof. Fukuoka, Chuo Univ | | Prof. Egashira, ICHARM | |

| Lecture | Control Measures for Landslide | e & Debris Flow | River Ecohydraul | ics | |
|------------|--|--|---|--|--|
| Number | DMP3840E | | DMP3870E Asso. Prof. Kelly Kibler Winter through Spring | | |
| Instructor | Prof. Koichi KONI | 00 | | | |
| Period | Fall through Wint | ter | | | |
| | Lecture | Lecturer | Lecture | Lecturer | |
| 1 | Outline of sediment-related disasters and Sabo projects | Prof. Kondo, SABO Technical Center | Dynamic equilibrium of rivers and effective discharges for geomorphic work | Asso. Prof. Kelly Kibler, ICHARM | |
| 2 | Sediment yield, transport and deposition in a river basin | Prof. Sasahara, Kouchi Univ. | Physical aquatic habitat of lotic ecosystems | Asso. Prof. Kelly Kibler, ICHARM | |
| 3 | Sabo planning and control of sediment transport | Prof. Sasahara, Kouchi Univ. | Specialized use of hydraulic habitats by aquatic organisms (I) | Asso. Prof. Kelly Kibler, ICHARM | |
| 4 | Planning and design of Sabo facilities | Prof. Sasahara, Kouchi Univ. | Specialized use of hydraulic habitats by aquatic organisms (II) | Asso. Prof. Kelly Kibler, ICHARM | |
| 5 | Restoration of vegetation on wasteland and its effects | · · · · · · · · · · · · · · · · · · · | Natural flow regimes and hydrologic alteration | Asso. Prof. Kelly Kibler, ICHARM | |
| 6 | | Dr. Osanai, Group Leader, PWRI | Flow restoration and environmental flows | Asso. Prof. Kelly Kibler, ICHARM | |
| 7 | Introduction of landslides | Dr. Tsunaki, Division chief, SABO Technical Center | Aquatic-terrestrial ecosystem linkages | Asso. Prof. Kelly Kibler, ICHARM | |
| 8 | Survey and emergency response for landslides | Dr. Tsunaki, Division chief, SABO Technical Center | Ecosystem disturbance | Asso. Prof. Kelly Kibler, ICHARM | |
| 9 | Permanent measures for landslide damage reduction | Dr. Tsunaki, Division chief, SABO Technical Center | Hydrogeomorphic interaction: river response to flow and sediment alteration | Asso. Prof. Kelly Kibler, ICHARM | |
| 10 | Warning and evacuation system for sediment-related disasters | | Environmental Impacts of Dams Guest Lecturer | Mr. Iwami, ICHARM | |
| 11 | Hazard mapping for sediment- related disasters | | Ecosystem services and river restoration | Asso. Prof. Kelly Kibler, ICHARM | |
| 12 | Training of hazard mapping for sediment-related disasters (1) | Dr. Takanashi, Advisor, Asia Air Survey CO.,LTD | Environmental Impacts of Dams | Prof. Sumi, Kyoto Univ | |
| 13 | Training of hazard mapping for sediment-related disasters (2) | Dr. Takanashi, Advisor, Asia Air Survey CO.,LTD | Sediment Management in Reservoirs | Prof. Sumi, Kyoto Univ | |
| 14 | Application of Sabo/landslide projects to other countries (1) | Prof. Kondo, Dr. Osanai | Sediment Management in Reservoirs | Prof. Sumi, Kyoto Univ | |
| 15 | Application of Sabo/landslide projects to other countries (2) | Prof. Kondo, Dr. Osanai | Exam | | |

| Lecture Number | Computer Programming DMP1800E Asso. Prof. Takahiro SAYAMA | | Basic Practice on Flood Forecasting & Inundation Analysis DMP2860E Asso. Prof. Takahiro SAYAMA | | Advanced Practice on Flood Forecasting & Inundation Analysis DMP3802E | |
|-------------------|--|--|---|--|---|--|
| | | | | | | DOGINU |
| Instructor | | | | | Asso. Prof. Atsuhiro YOROZUYA | |
| Period | Fall through Wint | 1 | Fall through Spri | 1 | Fall through Spr | 1 |
| 1 | Lecture Introduction of Computer Programming with Fortran90 | Lecturer Asso. Prof. Sayama, ICHARM | Lecture Geographic Information System (GIS) (1) | Lecturer Dr. Kwak, Research Specialist, ICHARM | Lecture Advanced Geographic Information System (GIS) (1) | Lecturer Dr. Kwak, Research Specialist, ICHARM |
| 2 | Variables | Asso. Prof. Sayama, ICHARM | Geographic Information System (GIS) (2) | Dr. Kwak, Research Specialist, ICHARM | Advanced Geographic Information System (GIS) (2) | Dr. Kwak, Research Specialist, ICHARM |
| 3 | Arithmetic Calculation | Asso. Prof. Sayama, ICHARM | Geographic Information System (GIS) (3) | Dr. Kwak, Research Specialist, ICHARM | Advanced Geographic Information System (GIS) (3) | Dr. Kwak, Research Specialist, ICHARM |
| 4 | Program Structure (if) | Dr. Hasegawa, ICHARM | Geographic Information System (GIS) (4) | Dr. Kwak, Research Specialist, ICHARM | Advanced Geographic Information System (GIS) (4) | Dr. Kwak, Research Specialist, ICHARM |
| 5 | Program Structure (if) | Dr. Hasegawa, ICHARM | Rainfall-runoff-inundation modeling (1) | Asso. Prof. Sayama, ICHARM | Advanced Remote Sensing (1) | Asso. Prof. Yorozuya ICHARM |
| 6 | I/O Statement | Dr. Hasegawa, ICHARM | Rainfall-runoff-inundation modeling (2) | Asso. Prof. Sayama, ICHARM | Advanced Remote Sensing (2) | Asso. Prof. Yorozuya ICHARM |
| 7 | Program Structure (do loop) | Dr. Hasegawa, ICHARM | Rainfall-runoff-inundation modeling (3) | Asso. Prof. Sayama, ICHARM | Advanced Remote Sensing (3) | Asso. Prof. Yorozuya ICHARM |
| 8 | Program Structure (do loop) | Dr. Hasegawa, ICHARM | Rainfall-runoff-inundation modeling (4) | Asso. Prof. Sayama, ICHARM | Advanced hydrological model (RRI/BTOP/IFAS) (1) | ICHARM researcher |
| 9 | Quiz(1) | Dr. Hasegawa, ICHARM | Runoff analysis with IFAS (1) | Dr. Shrestha, Researcher, ICHARM | Advanced hydrological model (RRI/BTOP/IFAS) (2) | |
| 10 | Hydrologic Application Exercise (1) | Asso. Prof. Sayama, ICHARM | Runoff analysis with IFAS (2) | Dr. Shrestha, Researcher, ICHARM | Advanced hydrological model (RRI/BTOP/IFAS) (3) | |
| 11 | Arrays | Dr. Ushiyama, ICHARM | Runoff analysis with IFAS (3) | Dr. Shrestha, Researcher, ICHARM | Advanced hydrological model (RRI/BTOP/IFAS) (4) | |
| 12 | Arrays | Dr. Ushiyama, ICHARM | Large-scale Runoff analysis with BTOP (1) | Dr. Gusyev, Research Specialist, ICHARM | Advanced hydrological model (RRI/BTOP/IFAS) (5) | |
| 13 | Procedures and Structured Programming (subroutine, function) | Dr. Ushiyama, ICHARM | Large-scale Runoff analysis with BTOP (2) | Dr. Gusyev, Research Specialist, ICHARM | Advanced hydrological model (RRI/BTOP/IFAS) (6) | |
| 14 | Quiz(2) | Dr. Ushiyama, ICHARM | Large-scale Runoff analysis with BTOP (3) | Dr. Gusyev, Research Specialist, ICHARM | Advanced hydrological model (RRI/BTOP/IFAS) (7) | |
| 15 | Hydrologic Application Exercise (2) | Asso. Prof. Sayama, ICHARM | Remote Sensing for Inundation Mapping (RS) | ICHARM researcher | Advanced hydrological model (RRI/BTOP/IFAS) (8) | |

Curriculum (Elective course)

| Lecture | Site Visit of Water-related | | | | | |
|------------|---|----------------------|--|--|--|--|
| Number | Management Practice in Japan DMP3900E | | | | | |
| Instructor | Asso. Prof. Kelly Kibler | | | | | |
| Period | Fall through Summer | | | | | |
| TOTIOU | Lecture | Lecturer | | | | |
| 1 | Diversion channel | MLIT local office | | | | |
| 2 | Super levee | MLIT local office | | | | |
| 3 | Wire, Water gate | MLIT local office | | | | |
| 4 | Disaster management station | MLIT local office | | | | |
| 5 | River administration in normal time | MLIT local office | | | | |
| 6 | Awareness enlightening activities for flood (Flood mark, Water level indication tower, etc.) | MLIT local office | | | | |
| 7 | Retarding basin | MLIT local office | | | | |
| 8 | Metropolitan area outer underground discharge channel | MLIT local office | | | | |
| 9 | Integrated flood management in Tsurumi River | MLIT local office | | | | |
| 10 | Dam | MLIT local office | | | | |
| 11 | Sabo work | MLIT local office | | | | |
| 12 | Discontinuous levee | MLIT local office | | | | |
| 13 | Pumping station | MLIT local office | | | | |
| 14 | (others) | MLIT local office | | | | |
| 15 | (others) | MLIT local office | | | | |

Subject: Computer Programming

Course number : DMP1800E Instructor : Assoc. Prof. Takahiro SAYAMA Term / Time : Fall

1 Course Description

This course provides general knowledge on Fortran90 computer programming and its skills for solving water-related problems covered in Course No. DMP2800E "Hydrology", No. DMP2810E "Hydraulics", No. DMP3800E, No. DMP3810E "Flood Hydraulics and Sediment Transport" and No. DMP2860E "Basic Practice on Flood Forecasting & Inundation Analysis".

2 Course Outline (Course Topics)

Week

- 1 : Introduction of Computer Programming with Fortran90
- 2 : Variables
- 3 : Arithmetic Calculation
- 4 : Program Structure (if)
- 5 : Program Structure (if)
- 6 : I/O Statement
- 7 : Program Structure (do loop)
- 8 : Program Structure (do loop)
- 9 : Quiz(1)
- 1 0 : Hydrologic Application Exercise (1)
- 1 1 : Arrays
- 1 2 : Arrays
- 1 3 : Procedures and Structured Programming (subroutine, function)
- 1 4 : Quiz(2)
- 1 5 : Hydrologic Application Exercise (2)
- 3 Grading

Quiz (50%), Reports (50%)

If a report is late for the deadline, it will be not evaluated.

4 Textbooks

Reference: Fortran95/2003 for Scientists and Engineers (Third Ed.), by Stephen J. Chapman, McGraw-Hill,

Subject: Hydrology

Course number : DMP2800E Instructor : Prof. Toshio KOIKE Term / Time : Fall through Winter

1 Course Description

Water is a key which makes a bridge between the socio benefit areas including agriculture and forestry, health, energy and human settlement and the geophysical and bio-geochemical water cycle processes in atmosphere, land and oceans. To establish a physical basis on water cycle, this course aims to introduce important roles of water in climatological and meteorological processes and the basic concepts of hydrology including understanding, observing and modeling of hydrologic processes. Remote sensing and statistic and stochastic approaches are introduced as advanced facets of hydrology.

2 Course Outline (Course Topics)

- (1) Climate System and Water Cycle
- 1) Water properties and their roles in climate system
- 2) Characteristics of moist air and precipitation
- 3) Global energy and water cycle
- (2) Hydrological Processes, In-situ Observations and Modeling
 - 1) River basin hydrological processes
 - 2) Atmosphere-land interaction
 - 3) Soil moisture and ground water
 - 4) Runoff
 - 5) River basin hydrological modelling
- (3) Remote Sensing of Hydrology
 - 1) Electromagnetic theory as a basis of remote sensing
 - 2) Ground-based remote sensing radar
 - 3) Space-based remote sensing *satellite*
- (4) Water Resources Planning and Management
 - 1) Frequency and time series analysis
 - 2) Cost-benefit analysis and optimization
 - 3) Climate change impact assessment and adaptation
- 3 Grading

Active participation(25%), Short Reports(25%), Final Examination(50%)

4 Reference

- (1) Roland B.Stull: An Introduction to Boundary Layer Meteorology, KLUWER ACADEMIC PUBLISHERS.
- (2) J.R.Holton: An Introduction to Dynamic Meteorology, Academic Press.
- (3) Dingman, R.: Physical Hydrology, Prentice-Hall, Inc.

Subject: Hydraulics

Course number : DMP281E Instructor : Prof. Guangwei HUANG; Dr. Atsuhiro YOROZUYA Term / Time : Fall

1. Course Description

It provides instruction in fundamental concepts and theories for the analysis of open channel flows, and step-by-step guidance for flood wave propagation computation. Besides, laboratory flume experiment and on-site flow measurement training will be conducted to help students better understand the theories and its applications.

Course Goal:

To enable students to conduct professional channel flow analysis and applications and to develop independent learning and problem solving skills. After completing this course, you will be able to...

- 1. set up systems of equations representing flow through channel systems
- 2. perform 1-D steady and unsteady flow analysis of open channel systems
- 3. apply solution approaches to levee design
- 4. conduct flow discharge measurement
- 5. present technical information effectively
- 2. Course Outline (Course Topics)
 - I. Basic principles of open channel flows
 - Mathematics for Hydraulics
 - Introduction & Fundamental equations
 - Flow resistance in open channel
 - Flow resistance calculation in engineering practice
 - Basics of water surface profiles of open channel flow
 - Basics of flood wave
 - II. Experimental study
 - Experimental study about flow resistance and varied flows
 - III. Detailed tutorials on open channel flows
 - Systematic classification of water surface profiles
 - Numerical solution of the gradually-varied flow equation
 - Hydraulic jump and its application
 - Unsteady flow models
 - Preissmann scheme for unsteady flow
 - Explicit Forward-Time-Centre-Space scheme for unsteady flow
 - Channel design and hydraulic structures
 - Practical aspects of 2-D flow simulation

- IV. Flow measurement
- Different types of flow measurements
- On site measurement of flow measurement

Final exam

3. Grading:

Class participation (30%), Quiz and exercise (30%), Examination (40%)

4. Reference books

Open-channel Hydraulics, Ven Te Chow; Practical aspects of computational river hydraulics, J.A. Cunge, F.M. Holly, Jr., A. Verwey. Fluid Mechanics and Hydraulics, R. V. Giles, J. B. Evett, and C. Lin.

Handouts will be distributed.

Annex

Subject: Basic Concepts of Integrated Flood Risk management (IFRM)

Course number: DMP2820E Instructor: Kuniyoshi Takeuchi Term / Time: Fall

1 Course Description

This course teaches the basic concepts of "Integrated Flood Risk Management (IFRM)" as part of Integrated Water Resources Management (IWRM). The mechanism of forming disaster risk as a combination of natural hazard, exposure of vulnerability and coping capacity will be emphasized. International policy development in the fields of environment, sustainable development, water resources management and disaster risk reduction will be extensively covered. New concepts of IWRM at basin scale will be introduced and, as a concrete example, Japanese flood management experiences will be studied. Adaptation to anticipated climate change and other global changes will also be covered.

- 2 Course Outline (Course Topics)
- 1. Introduction: What is natural disaster? Risk, Hazard and Vulnerability
- 2. PAR Model (1) Root causes, progress of dynamic pressure and unsafe conditions
- 3. PAR Model (2) Concrete examples
- 4. ACCESS Model
- 5. Disaster management cycle; Hyogo Framework for Action
- 6. IFRM and traditional FRM; IFRM as part of IWRM
- 7. Concept of IWRM (1): Agenda 21, Global Water Partnership
- 8. Concept of IWRM (2): Guideline for IWRM at basin scale
- 9. Japanese experiences (1) Flood damages and flood control investment
- 10. Japanese experiences (2) Pollution and ground subsidence control
- 11. Japanese experiences (3) Comprehensive flood management measures and policy evolution from river to basin
- 12. Global trends (1) Impact of climatic change
- 13. Global trends (2) International actions
- 14. Future Issues of IFRM: Adaptation; Aging society; Depopulation; Social Capital;
- 15. Examination

3 Grading

Active participation(25%), Reports(25%), Final Examination(50%)

4 Textbooks

4-1 Required

 Ben Wisner, Piers Blaikie, Terry Cannon and Ian Davis, At Risk -natural hazards, people's vulnerability and disasters- (Routledge, London & NY, 2004)

 UNESCO IWRM guidelines steering committee, IWRM Guidelines at River Basin Level: Part 1-1 Principles, 2-1 Part 2-1 Coordination, 2-2 Flood Management, 2-3 Irrigation. (UNESCO, 2009)

Annex

Subject: Urban Flood Management and Flood Hazard Mapping

Course number : DMP2870E Instructor : Prof. Shigenobu TANAKA Term / Time : Fall through Spring

1 Course Description

This course is specifically designed to study urban flood management. In the first stage of the course, students will learn about Japanese systems for flood risk management, such as relevant laws, river planning, flood control structures and comprehensive flood control measures for urban areas. The second stage aims to acquire knowledge required to promote early public evacuation. Students will also study flood frequency analysis, topography and psychological aspects underlying public behavior during disaster.

2 Course Outline (Course Topics)

Week

| 1 : Laws for flood risk management in Japan | Prof. TANAKA |
|--|--------------|
| 2 : Flood control planning | Prof. TANAKA |
| 3 : Local disaster management plan | Prof. TANAKA |
| 4 : Flood control structure | Mr. Kamoto |
| 5 : Case study of comprehensive flood control measures -Tsurumi river- | Mr. Imbe |
| 6 : Flood hazard map | Prof. TANAKA |
| 7 : Evacuation Plan with Flood Forecast | Prof. TANAKA |
| 8 : Flood frequency analysis(1) | Prof. TANAKA |
| 9 : Flood frequency analysis(2) | Prof. TANAKA |
| 1 0 : Flood frequency analysis(3) | Prof. TANAKA |
| 1 1 : Emergency operation | |
| $1 \ 2 \ :$ Geomorphology around rivers and alluvial plain (1) | |
| | |

- 1 3 : Geomorphology around rivers and alluvial plain (2)
- 1 4 : Developments in social sciences on people's reactions and responses to disasters
- 1 5 : Examination
- 3 Grading

Reports (40%), Final Exam (60%)

If a report is late for the deadline, it will be not evaluated.

4 Textbooks

4-1 Required

"Local Disaster Management and Hazard Mapping" (2009), ICHARM

4-2 Others

Subject: Basic Practice on Flood Forecasting & Inundation Analysis

Course number : DMP2890E Instructor : Assoc. Prof. Takahiro SAYAMA Term / Time : Fall

1 Course Description

The objective of this course is to introduce the basic technique for undertaking flood forecasting and inundation analysis in poorly-gauged basins using state-of-the-art global information and technologies. The course consists of five components: practice on the basic of Geographic Information System (GIS), introduction of Rainfall-Runoff-Inundation (RRI) modeling, practice on Integrated Flood Analysis System (IFAS) and Block-wise use of TOPMODEL (BTOP) for runoff analysis, followed by Remote Sensing (RS) for inundation mapping.

2 Course Outline (Course Topics)

Week

- 1 : Geographic Information System (GIS) (1) Basic concept
- 2 : Geographic Information System (GIS) (2) Working with ArcGIS
- 3 : Geographic Information System (GIS) (3) ArcGIS surface analysis
- 4 : Geographic Information System (GIS) (4) ArcGIS hydrology analysis
- 5 : Rainfall-runoff-inundation modeling (1) Basic Concept
- 6 : Rainfall-runoff-inundation modeling (2) Model run with tutorial data
- 7 : Rainfall-runoff-inundation modeling (3) Topographic data preparation
- 8 : Rainfall-runoff-inundation modeling (4) Parameter setting
- 9 : Runoff analysis with IFAS (1) Data import, Model building
- $1 \hspace{.1in} 0 \hspace{.1in}$: Runoff analysis with IFAS (2) Parameter estimation
- 1 1 : Runoff analysis with IFAS (3) Validation of calculated discharge
- 1 2 : Large-scale Runoff analysis with BTOP (1) Basic concept
- 1 3 : Large-scale Runoff analysis with BTOP (2) Data preparation
- $1 \ 4 \ :$ Large-scale Runoff analysis with BTOP (3) Running model
- $1\,\,5\,$: Remote Sensing for Inundation Mapping (RS) Basic concept & case study

3 Grading

Reports (100%)

If a report is late for the deadline, it will be not evaluated.

4 Textbooks

- 4-1 Required
- 4-2 Others

Material made by the instructors

Subject: Advanced Practice on Flood Forecasting & Inundation Analysis

Course number : DMP3802E Instructor : Adjunct Prof. Atsuhiro YOROZUYA Term / Time : Winter

1 Course Description

The objective of this course is to build deeper capacities for undertaking hydrological tools, which are expecting to be applied in the individual study. Students are expected to preliminarily take Basic Practice on Flood Forecasting & Inundation Analysis.

The course consists of three components; practice on the Advanced Geographic Information System (GIS), the Advanced Remote Sensing, and the Advanced hydrological models. The Advanced hydrological models are composed with three different topics, such as learning of Rainfall-Runoff-Inundation modeling (RRI), Block-wise use of TOPMODEL (BTOP), Integrated Flood Analysis System (IFAS). The Students need to select one topic depending on their individual study.

2 Course Outline (Course Topics)

Week

- 1 : Advanced Geographic Information System (GIS) (1) ArcGIS Data management
- 2 : Advanced Geographic Information System (GIS) (2) ArcGIS Data processing
- 3 : Advanced Geographic Information System (GIS) (3) ArcGIS Spatial analysis
- 4 : Advanced Geographic Information System (GIS) (4) Model-builder window in ArcGIS
- 5 : Advanced Remote Sensing (1) Satellite image preparation
- 6 : Advanced Remote Sensing (2) Image analysis with tutorial data with ArcGIS
- 7 : Advanced Remote Sensing (3) Application of image analysis with ArcGIS
- 8 : Advanced hydrological model (RRI/BTOP/IFAS) (1)
- 9 : Advanced hydrological model (RRI/BTOP/IFAS) (2)
- 1 0 : Advanced hydrological model (RRI/BTOP/IFAS) (3)
- 1 1 : Advanced hydrological model (RRI/BTOP/IFAS) (4)
- 1 2 : Advanced hydrological model (RRI/BTOP/IFAS) (5)
- 1 3 : Advanced hydrological model (RRI/BTOP/IFAS) (6)
- 1 4 : Advanced hydrological model (RRI/BTOP/IFAS) (7)
- 1 5 : Advanced hydrological model (RRI/BTOP/IFAS) (8)

3 Grading

Participation (100%)

- 4 Textbooks
 - 4-1 Required
 - 4-2 Others

Material made by the instructors

Subject: Flood Hydraulics and River Channel Design

Course number : DMP3810E Instructor : Prof. Shoji FUKUOKA Term / Time : Fall

1 Course Description

This course provides the basic knowledge necessary for planning and designing the structural measures for Integrated Flood Risk Management (IFRM). The course first describes the river administration and planning for application of IFRM. Especially the methodology of comprehensive river management will be emphasized that includes planning of flood hydraulics, flood controls, river structures and sediment movement to river channels. This will be followed by specific technologies of channel control and channel improvement.

2. Course Outline (Course Topics)

Week

- 1. Outlines of characteristics and management of Japanese rivers.
- 2. Occurrence of flood flows.
- 3. Propagation of hydrographs of water level and discharge in flood flows.
- 4. Flow resistance in rivers with compound channels.
- 5. Prediction method of flow resistance in compound channels and application to river channel design.
- 6. Quasi-two dimensional analysis of flood flows in rivers with vegetations.
- 7. Effects of Channel Vegetations on Flood Propagation
- 8. Relationship between dimensionless width, depth and discharge in rivers - Learning from natural rivers
- 9. River cross-sections harmonizing the flood control and river environment
- 10. Flow in the dam reservoir during floods
- 11. Flood flow and Bed variations in the Ishikari River
- 12. Flow and Bed variations in the Hi-i river sections before and after the flow diversion
- 13. Effects of the Watarase retarding basin on flood control by in Tone river system
- 14. Design Method of No.2 Consolidation Work in the Shinano River
- 15. Summary of "Flood Hydraulics and River Channel Design"

3 Grading

Reports (30%) Final examination (70%)

- 4 Textbooks
 - 4-1 Required
 - 4-2 Others

Subject: Mechanics of Sediment Transportation and Channel Changes

Course number : DMP 3820E Instructor : Prof. Shinji EGASHIRA Term / Time : Fall through Winter

1 Course Description

Sediment transportation takes place in various forms such as bed-load, suspended load, debris flow etc. and its spatial imbalance causes river bed degradation and aggradation, side bank erosion, sand bar formation and channel shifting. Such channel changes will be suitable for ecological systems, if they are within an allowable level. However, if these are over some critical level, flood and sediment disasters will happen. This course provides methods for evaluating sediment transportation and associated channel changes with attention focused on basic principles of sediment mechanics. In addition, methods of sediment management are discussed for disaster mitigation as well as for developing a suitable channel condition.

2 Course Outline (Course Topics)

Week

- 1 : Introduction (1)
 - Characteristics of sediment
- 2: Introduction (2)
 - Sediment transportation and corresponding channel changes
 - Methods to evaluate channel changes
- 3 : Mechanics of sediment transportation (1)
 - Parameters associated with sediment transportation
- 4 : Mechanics of sediment transportation (2)
 - Critical condition for initiating bed load
- 5 : Mechanics of sediment transportation (3)
 - Bed load formulas
- 6 : Mechanics of sediment transportation (4)
 - Bed load formulas
- 7 : Mechanics of sediment transportation (5)
 - Extension of bed load formula to non-uniform sediment
- 8 : Mechanics of sediment transportation (6)
 - Suspended load
- 9 : Mechanics of debris flow (1)
 - Constitutive equations
 - Debris flow characteristics over erodible beds
- 1 0 : Mechanics of debris flow (2)
 - A bed load formula derived from constitutive equations
- 1 1 : Bed forms and flow resistance (1)
 - Geometric characteristics of bed forms
 - Formative domain of bed forms

- 1 2 : Bed forms and flow resistance (2)
 - Flow resistance
- 1 3 : Prediction of channel changes (1)
 - Governing equations employed in steep areas
 - Topographic change in steep areas
- 1 4 : Prediction of channel changes (2)
 - Governing equations employed in alluvial reaches
 - Topographic change in alluvial reaches
- 1 5 : Method to predict sediment transport process in drainage basins -Sediment management in drainage basin
- 3 Grading
 - 50 points for reports and short quizzes
 - 50 points for the examination at the end of semester
 - Notice: Either a report or a short quiz is assigned every two weeks, regarding questions illustrated at the end of each chapter in Lecture Note.
- 4 Textbooks
 - 4-1 Required
 - Egashira, S. (2009): Mechanics of Sediment Transportation and River Changes, Lecture Note 4-2 Others
 - Sturm, T. W. (2001): Open Channel hydraulics, McGraw-Hill.
 - Graf, W. H. (1997): Fluvial Hydraulics, Wiley.
 - Julien Pierre: River Mechanics, Cambridge University Press (Website: http://www.cambridge.org/us/catalogue/catalogue.asp? isbn=9780521529709)(http://www.amazon.co.jp/River-Mechanics-Pierre-Y-julien/ dp/0521529700)
 - Albert Gyr and Klaus Hoyer: Sediment Transport, A Geophysical Phenomenon, Springer Netherlands

(http://www.springerlink.com/content/q0x656/)

• Ashida K., Egashira S. and Nakagawa H. (2008), River Morphodynamics for the 21st Century, Kyoto University Press (in Japanese)

Subject: Control Measures for Landslide & Debris Flow

Course number : DMP 3840E Instructor : Prof. Koichi KONDO Term / Time : Fall through Winter

1 Course Description

This course provides the necessary knowledge and understanding of landslide and debris flow phenomena and their control measures necessary to exercise the IFRM. The lecture will illustrate the devastating phenomena and the causes of landslides and debris flows and provide the basic concepts of the measures for sediment-related disasters, so-called Sabo Works which is executed in the hill slopes and the channels. It will cover the important role of hazard mapping for sediment-related disasters in both structural and non-structural measures.

2 Course Outline (Course Topics)

Week

| 1. Outline of sediment-related disasters and Sabo projects | Prof. Kondo |
|--|----------------|
| 2. Sediment yield, transport and deposition in a river basin | Prof.Sasahara |
| 3. Sabo planning and control of sediment transport | Prof.Sasahara |
| 4. Planning and design of Sabo facilities | Prof. Sasahara |
| 5. Restoration of vegetation on wasteland and its effects | Dr.Osanai |
| 6. Countermeasures for earthquake-induced natural Dams | Dr. Osanai |
| 7. Introduction of landslides | Dr. Tsunaki |
| 8. Survey and emergency response for landslides | Dr.Tsunaki |
| 9. Permanent measures for landslide damage reduction | Dr. Tsunaki |
| 1 0. Warning and evacuation system for sediment-related disasters | Dr.Hara |
| 1 1. Hazard mapping for sediment-related disasters | Dr. Takanashi |
| 1 2. Training of hazard mapping for sediment-related disasters (1) | Dr. Takanashi |
| 1 3. Training of hazard mapping for sediment-related disasters (2) | Dr. Takanasi |
| 1 4. Application of Sabo/landslide projects to other countries (1) | Prof.Kondo |
| | Dr. Osanai |
| 1 5. Application of Sabo/landslide projects to other countries (2) | Prof.Kondo |
| | Dr. Osanai |
| | |

3 Grading

Class participation (30%) Report and final examination (70%)

4 Textbooks

4-1Required

4-2 Others

Subject: River Ecohydraulics

Course number : DMP3870E Instructor : Assoc. Prof. Kelly Kibler Term / Time : Fall

1 Course Description

Modification of natural rivers is often necessary to protect against losses of human lives and property related to water and sediment-related hazards. However, without careful planning, river modification may lead to ecosystem degradation. To support sustainable and multi-objective management of rivers and aquatic resources, this course investigates fundamental linkages between physical processes, management actions, and ecological responses. Students will explore processes relevant to low- and high-gradient river systems, gaining knowledge at the intersection of fluvial geomorphology, river engineering, and stream ecology theory.

2 Course Outline (Course Topics)

Week

- 1 : Dynamic equilibrium of rivers and effective discharges for geomorphic work
- 2 : Physical aquatic habitat of lotic ecosystems
- 3 : Specialized use of hydraulic habitats by aquatic organisms (I)
- 4 : Specialized use of hydraulic habitats by aquatic organisms (II)
- 5 : Natural flow regimes and hydrologic alteration
- 6 : Flow restoration and environmental flows
- 7 : Aquatic-terrestrial ecosystem linkages**
- 8 : Ecosystem disturbance
- 9 : Hydrogeomorphic interaction: river response to flow and sediment alteration
- 1 0 : Environmental Impacts of Dams Guest Lecturer, Mr. Iwami, ICHARM
- 1 1 : Ecosystem services and river restoration
- 1 2 : Environmental Impacts of Dams, Professor Sumi, Kyoto University
- 1 3 : Sediment management in reservoirs (I), Professor Sumi, Kyoto University
- 1 4 : Sediment management in reservoirs (II), Professor Sumi, Kyoto University
- 1 5 : Exam

** Supplement activity to Lecture 7: Extra credit viewing of film *Riverwebs*, outside of class time.

3 Grading

60% Assignments, readings, and participation 40% Exams and short quizzes

4 Textbooks

4-1 Other- Primary academic literature, provided by the instructor

Subject: Site Visit of Water-related Disaster Management Practice in Japan

Course number : DMP3900E Instructor : Asso. Prof. Kelly Kibler Term / Time : Fall through Summer

1 Course Description

This course provides opportunities for students to actually visit and study flood control structures in Japan, which are introduced in other courses. The structures include river levees, flood retarding basins, dams, and sabo structures. After each study visit, students will be required to submit a report comparing the target structures in Japan and those in their countries.

2 Course Outline (Course Topics)

- 1 : Diversion channel
- 2: Super levee
- 3 : Wire, Water gate
- 4 : Disaster management station
- 5 : River administration in normal time
- 6 : Awareness enlightening activities for flood (Flood mark, Water level indication tower, etc.)
- 7 : Retarding basin
- 8 : Metropolitan area outer underground discharge channel
- 9 : Integrated flood management in Tsurumi River
- 1 0 : Dam
- 1 1 : Sabo work
- 1 2 : Discontinuous levee
- 1 3 : Pumping station

3 Grading

Attendance (60%), Report (40%)

If a report is late for the deadline, it will be not evaluated.

- 4 Textbooks
 - 4-1 Required
 - 4-2 Others

Visit to Nikko(TONE RIVER BASIN)

Dam, Sabo

[29th October (Wed)]

10:00 Leave TBIC

10:30 ICHARM

(JICA bus)

11:30-12:30 Lunch (at roadside restaurant "Michi-no-eki GOKA") (道の駅ごか)

(JICA bus)

14:00-16:00 Tone Canal Management and Construction Office of Japan Water Agency 利根導水総合事業所(埼玉県行田市) ↓

(JICA bus)

17:30 Utsunomiya City (Chisan Hotel)

[30th October (Thu)]

8:00 Departure from hotel

 \downarrow (JICA bus)

8:30-10:00 Lecture on collaboration of dams along Kinu River (at Kinu Gawa Integrated Dam Control Office of MLIT in Utsunomiya City)

(JICA bus)

(JICA bus) Buy your lunch at a convenience store

(JICA bus) Lunch on the way

(JICA bus)

.....

13:00-14:15 Site visit at Kawaji Dam

 \downarrow (JICA bus)

14:30-16:00 Site visit at Yunishigawa Dam

(JICA bus)

18:30 Utsunomiya City (Chisan Hotel)

[31st October (Fri)]

7:30 Depart from the hotel

(JICA bus) Buy your lunch at a convenience store

9:00-11:00 Lecture of Nikko Sabo works

(JICA bus) Lunch on the way

13:30-15:30 Lecture of Ashio Sabo works

(JICA bus) via ICHARM & Tsukuba sta.

19:00 Arrival at TBIC

Site Visit

Urban River in Japan

[17th December (Wed)]

11:00 Leave from TBIC

Hitachino Ushiku Sta. 11:15 => 12:20 Ueno Sta. 12:30 => 12:52 Saitama Shintoshin Sta.

Lunch at Saitama Shintoshin Sta.

(On foot)

14:20 Saitama Shintoshin Second Common Building for Government Offices 2F Reception

14:30-16:00 Lecture at Kanto Regional Bureau of MLIT

Flood forecasting and early warning system

(On foot)

Saitama Shintoshin Sta. 16:35 => 16:58 Ueno 17:05 => 17:54 Sakuragi-cho sta.

(On foot)

JICA Yokohama

[18th December (Thu)]

Buy your lunch at convenience store

8:30 JICA Yokohama

(On foot)

Sakuragi-cho Sta. 8:54 => 9:12 Kozukue Sta.

9:20 Tsurumi River Basin Information Center

| 9:30-10:30 | Lecture on Integrated River Basin Management by Mr. Imbe |
|------------|--|
| | Urban Flood Management and Flood Hazard Mappig |

- 10:30-11:30 Site visit at the Information Center
- 11:30-12:30 Lunch at the Information Center

Move by bus

13:00-14:00 Kawawa River Retarding Basin

| | (Under subway train depot, Yokohama-city) | |
|-------------|---|--|
| Move | by bus | |
| 14:20-14:30 | Kirigaoka Regulating Pond | |
| | (Kirigaoka, Midori-ku, Kawasaki-city) | |
| Move | by bus | |
| 14:50-16:00 | Onmawasi Park Underground Tunnel-type Reservoir | |
| | (Shimoasao, Asao-ku, Yokohama-city) | |
| Move | by bus | |
| 16:50-17:20 | Rainwater storage and infiltration system in individual house | |
| | (Prof. Takahashi's house : Todoroki, Setagaya-ku, Tokyo) | |
| Move | by bus | |
| 18:00 | JICA Tokyo | |

[19th December (Fri)]

| 9:30 | JICA Tokyo | |
|------|-------------|--|
| | Move by bus | |

10:00-11:30 Lecture at JMA

Move by bus

13:30-15:00 Edo Tokyo museum (Entrance Fee ¥300*13)

(On foot)

Ryogoku Sta. 15:34 => 13:38 Akihabara Sta. 15:41 => 15:45 Ueno Sta.15:52 => 16:52 Hitachino-Ushiku Sta. 17:10=>17:25 TBIC

World Conference on Disaster Risk Reduction

March 14th

Meeting time : 7:45 TBIC 7:50 =>On Foot => Kohyadai,Rikagaku-kenkyusyo bus stop 8:11=> (Tsuku-bus) =>8:35 Tsukuba center 8:47 => (TX) => 9:39 Akihabara sta. 9:55 => (JR) => 9:59 Ueno sta. 10:26 => (Shinkansen, Hayabusa13) => 11:52 Sendai sta. => (On Foot, 3miin.) => TKP Garden City Sendai **13:00-20:00 Conference** Sendai Sta. 21:15 => (Shinkansen, Hayabusa105) => 21:27 Furukawa sta. => (On Foot, 2min.) => Hotel Route Inn Furukawa sta. Stay in Furukawa city

March 15th

Meeting time: 8:45 Hotel 9:00 => (Chartered Bus) => 10:20 Hiyori-yama park in Ishinomaki city **10:20-11:05 Hiyori-yama park** (Chartered Bus) **11:10-12:00 Observation of Ishinomaki city** (Chartered Bus, Lunch) **13:15-14:30 Matsushima park** (Chartered Bus) Sendai sta.16:44 => (Shinkansen, Yamabiko150) => 18:42 Ueno sta. 19:08 => (JR) 19:12 Akihabara sta. 19:30 => (TX) => 20:15 Tsukuba 20:25 => (Tsuku-bus) => 20:46 Kohyadai,Rikagaku-kenkyusyo bus stop => TBIC

Niigata(Shinano River) Schedule

[23rd April (Thu)]

Meeting time: 6:15

TBIC 6:20 -> (on foot) -> Bus stop 6:34 -> (Kantetsu bus) -> Ushiku Sta. 7:06 -> (JR Joban Line) -> 8:08 Ueno Sta. 8:30 -> (Shinkansen "MAX Toki 307") -> 10:32 Niigata Sta.

We are meeting the ICHARM Researchers at Niigata Sta.

(JICA Bus)

11:00-12:00Lecture on Outline of Shinano River and Flood in the basin 信濃川下流河川事務所
(at Shinano River Downstream Work Office, MLIT)

(JICA Bus)

12:30-13:30 Lunch (AEON Niigata Nishi)

(JICA Bus)

14:30-17:00 Visiting at Ohkouzu Diversion Channel 大河津資料館

- > Museum of Ohkouzu Diversion Channel
- ➢ River mouth of the Channel

(JICA Bus)

17:40 Arrival at Hotel in Nagaoka City

[24th April (Fri)]

| 8:30 | Leave from hotel |
|-------------|--|
| (JICA | Bus) |
| 10:30-12:00 | Sagurigawa Dam, MLIT 三国川ダム |
| (JICA | Bus) |
| 13:20-14:00 | Lunch at the park Ojiya-shi Shinanogawa River Park |
| 14:00-19:00 | Exercise on River Discharge Measurement |
| | at Ojiya-shi Shinanogawa River park 小千谷市信濃川河川公園 |
| (JICA | Bus) |
| 20:00 | Arrival at Hotel (the same hotel) |

[25th April (Sat)]

8:30 Leave from hotel

Nagaoka Sta. 8:50 -> (Shinkansen "MAX Toki 310") ->10:26 Ueno Sta. 10:52 -> (JR Joban Line) -> 11:45 Ushiku Sta. 12:05 -> (Kantetsu Bus) -> Bus stip -> (on foot) -> TBIC Site Visit Yodo River Basin

$27^{th}_{\rm May\,(Wed)}$

8:10 TBIC 8:20 - (JICA Bus) \rightarrow 8:35 Hitachino-Ushiku Sta. 8:47 \rightarrow (JR) \rightarrow 9:53 Tokyo Sta. 10:10 \rightarrow (Shinkansen Nozomi 23) \rightarrow 12:40 Shin-Osaka Sta. 12:52 \rightarrow (JR Tohkaido Honsen) \rightarrow 12:56 Osaka sta. \rightarrow (On foot) \rightarrow Hotel (To left the belongings and have a lunch) \rightarrow 14:45 Higashi-umeda Sta. \rightarrow (Tanimachi line) \rightarrow 14:49 \rightarrow Temmanbashi Sta.

| 15:00-16:30 | Lecture by Kinki Regional Development Bureau90 min.(Lecture)••Damages caused by typhoon 18•Flood Prediction | |
|-------------|---|-----------------|
| | | Subway, On foot |
| Stay in | | |
| Osaka | | |

$28^{th}\,{\rm May\,(Thu)}$

| Leave at | | |
|-------------|--|--------------------|
| | | JICA Bus (60 min.) |
| 9:00-10:00 | Yodogawa museum | |
| | (Yodogawa river office in MLIT) 60 min. | |
| | $(Lecture \ 60 \ min. \ : The \ out \ line \ of \ Yodo \ basin)$ | |
| 10:00-11:00 | Site Visit (Yodogawa river office in MLIT) 60 min. | |
| | High-standard levee | |
| | • The Machines for | |
| | countermeasures against natural | |
| | disaster | |
| | | JICA Bus (70 min.) |
| 12:10 | 《Lunch at Arashiyama》 | |
| 13:00-14:00 | Site Visit (Yodogawa river office MLIT) 60 min. | |
| | • The area damaged by typhoon 18 (Togetsu bridge | |
| | in Arashiyama Area) | |
| | | JICA Bus (30 min.) |
| 15:00-16:00 | Winder her die | Entrance fee @400 |
| 15:00-16:00 | Kinkaku-ji | Parking fee |
| Stay in | | |
| Kyoto | | |

$29^{th}\,{}_{\rm May\,(Fri)}$

| Yodogawa Integrated Dam Control Office 60 min. | |
|---|--|
| (Lecture : Dam Operation for Typhoon No.18 in 2013) | |
| | JICA Bus (50 min.) |
| World Heritage Byoudoin | Entrance fee @600(Outside) @300 (Inside) Parking fee |
| | JICA Bus (15 min.) |
| Lunch at Amagase Dam | |
| Amagase Dam 60 min. (Site Visit) | |
| | JICA Bus |
| | |
| | (Lecture : Dam Operation for Typhoon No.18 in 2013) World Heritage Byoudoin Lunch at Amagase Dam Amagase Dam 60 min. |

$30^{th}\,{}_{\rm May\,(Sat)}$

| Leave at | | Leave luggage at |
|----------|----------------------------|---------------------|
| | | Kyoto sta. or Hotel |
| | | JICA BUS |
| 09:00- | Biwako Canal Memorial Hall | |
| 10:30 | | |
| | | JICA BUS |
| 11:00- | World Heritage Nijo Castle | Entrance fee @600 |
| 12:00 | | |
| | | JICA BUS |

Kyoto Sta. 14:45 \rightarrow (Shinkansen Nozomi 370) \rightarrow 17:03 Tokyo Sta. 17:25 \rightarrow (JR) \rightarrow 18:26 Ushiku 18:35 \rightarrow (Local bas) \rightarrow 18:50 TBIC

土木研究所資料 TECHNICAL NOTE of PWRI No.4340 September 2016

編集·発行 ©国立研究開発法人土木研究所

本資料の転載・複写の問い合わせは

国立研究開発法人土木研究所 企画部 業務課 〒305-8516 茨城県つくば市南原1-6 電話029-879-6754