

# Trans-Institutional Collaboration for Flood Management in Turkey

2<sup>nd</sup> World BOSAI Forum / IDRC 2019 09 - 12 November 2019 – Sendai / JAPAN



## **CONTENT**

**Flood Risk Management in Turkey** 

**Examples on Collaboration** 



#### Flood Risk Management in Turkey

NATIONAL **REGIONAL PROVINCIAL** Disaster and Emergency Regional Directorates of Governors Management Authority (AFAD) DSI Water Management Coordination Regional Directorates of Provincial Directorates of DSI Committee **DG** Forestry Disaster and Emergency DG Water Management (SYGM) Management Provincial **Directorates** State Hydraulic Works (DSI) Local Administrations

DG Meteorology (MGM)

DG Combat Against Desertification and Erosion (ÇEM)

DG Forestry (OGM)

Ministry of Environment and Urbanisation (ÇŞB)

Ministry of Health

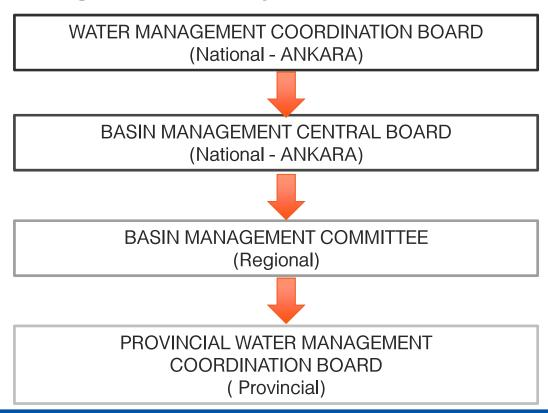
#### **Responsible Institutions for Flood in Turkey**







#### Flood Risk Management in Turkey







#### **Examples on Collaboration**

## SITE SURVEYS FOR DISASTERS

## **FLOODS SITE SURVEY**



- ✓ DSI is main reponsible for site survey of Flood
- ✓ The site survey making by DSI and AFAD together
- ✓ Flood site survey reports prepared by DSI and AFAD together
- ✓ According to result of the report;
  - ✓ Prevention measures taken over by DSI
  - ✓ Relocation taken over by AFAD



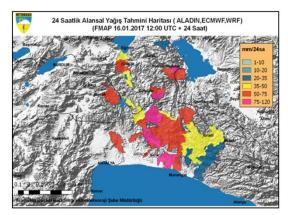


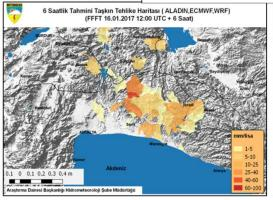


## Black Sea and Middle East Regional Flash Flood Guidance System:

- ✓ Within the Flash Flood Early Warning Project, Turkey has been determined the Black Sea and Middle East regional flood warning center in 2010, and the Southeast Europe regional warning center in 2013.
- ✓ In order to prevent flash flood damages, real time, highly accurate flash flood early warning model is used.
- Flash flood warning products, which were initially made on 1 numerical prediction model, are taken from 3 different models as of the second half of 2016.



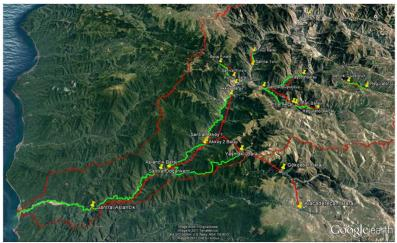












# Pilot project for river routing and finding inundation area for Harşit Basin:

✓ Working in cooperation with General Directorate of Meteorology, General Directorate of State Hydraulic Works, World Meteorological Organization (WMO), US Hydrologic Research Center (HRC).



## Pilot project for flash flood early warning system for Cendere Basin:

✓ In cooperation with General Directorate of Meteorology, Istanbul Metropolitan Municipality- Disaster Coordination Center (AKOM), World Meteorological Organization and US Hydrologic Research Center, works underway for the pilot project to be conducted in Istanbul.







## **Thank You For Your Attention**

#### www.afad.gov.tr

**Ozgur Tuna OZMEN** otuna.ozmen@afad.gov.tr








## Water Management Coordination Board:

(to Ensure high level coordination and cooperation)

to ensure inter-sectoral coordination, cooperation and acceleration of water investments for effective water management,

to develop strategies, plans and policies for the realization of the targets in national and international documents,

to evaluate the implementation of the issues that should be fulfilled by public institutions and organizations in watershed plans,



The Secretarial services of the Board and the monitoring and coordination of the implementation of the decisions taken are carried out by the General Directorate of Water Management (SYGM).







# **Basin Management Central Board:**

(to Ensure high level coordination and cooperation)

to ensure coordination and follow-up between institutions in preparation of flood management plans and flood control activities,

to follow the implementation of the prepared plans.

The secretariat of the Central Board of the Watershed Management is executed by the SYGM









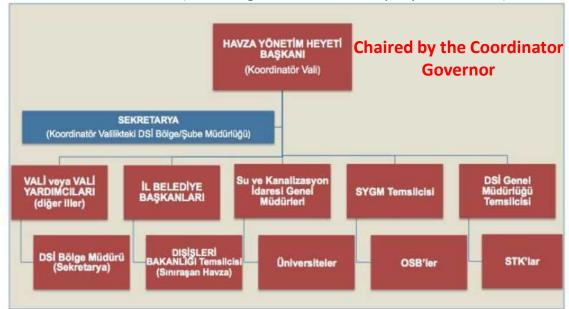
# **Basin Management Committee:**

(at Regional (watershed) level)

Monitoring and evaluate the implementation of flood management plans

Ensuring public access to information, consultation and active participation in the process of preparing, reviewing and updating flood and drought management plans.,

Representatives of organized industrial zone, university, municipility, DSI, SYGM and NGO (including Governors or Deputy Governors).



DSI Regional Directorate or DSI Branch Directorate executes the secretariat of the Committee.





**AFÀD** 

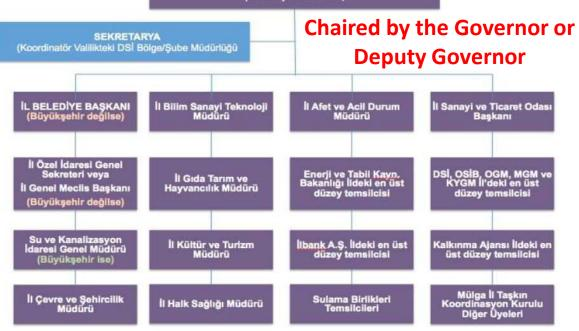


İL SU YÖNETİMİ KOORDİNASYON KURULU BAŞKANI (VALİ veya VALİ YRD.)

# **Provincial Water Management Coordination Committee:**

(at province level)

The Secretariat is executed by DSI Regional Directorate or DSI Branch Directorate.









Unfortunately, in some conditions municipalities neither could avoid development and preserve natural conditions nor neglect encroachmen of areas identified as floodplains (and even the riverbeds) as designated by DSİ. Further, there is a lack of supervision, and penalty mechanisms to control implementation in such vulnerable areas.





